


## **Eastern Kentucky**Flash Flood Risk and Vulnerability





Jane Marie Wix Warning Coordination Meteorologist - Jackson, KY

jane.wix@noaa.gov





# **Feb-March 2021**Major River Flooding







## December 10-11 Tornadoes in West and Central KY







# July 2022 Devastating Flash Flooding







## July 2022 Devastating Flash Flooding



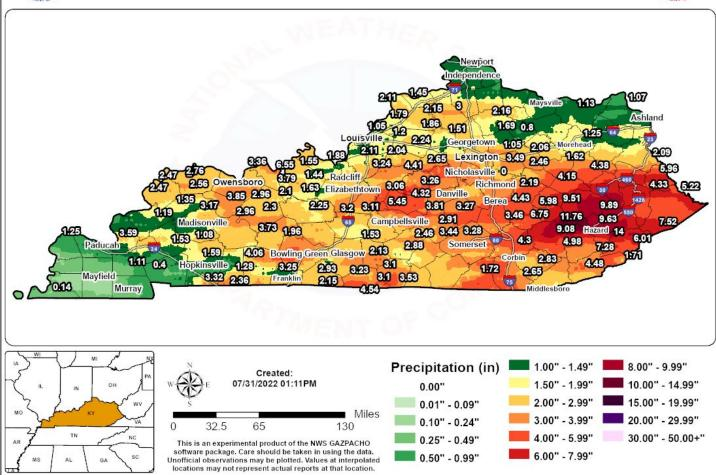


#### **National Weather Service State of Kentucky**

Rainfall Analysis 07/25/2022 08:00AM to 07/29/2022 08:00AM EDT

Analysis Data Source: NCEP Stage IV and Regional Observations









## July 2022 Devastating Flash Flooding



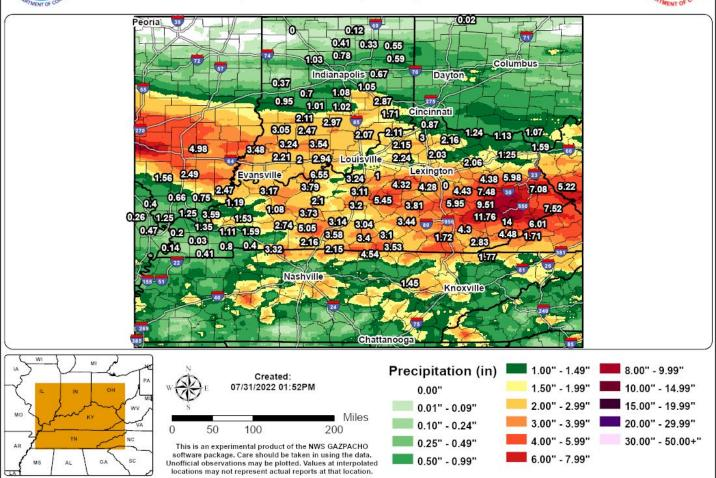


#### **National Weather Service**

Rainfall Analysis 07/25/2022 08:00AM to 07/29/2022 08:00AM EDT

Analysis Data Source: NCEP Stage IV and Regional Observations









# July 2022 Leading up to the event



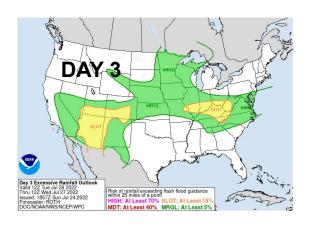
- Model Evaluation Group summary of the lead up to the event
  - Models
  - o WPC

(Marcel Caron, Logan Dawson, and Geoff Manikin)



### WPC Days 1-3 Excessive Rainfall Outlooks July 26-27

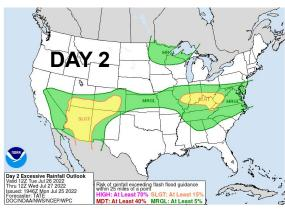




DAY 1

Day 1 Excessive Rainfall Outlook Valid 16Z Tue Jul 26 2022

Thru 12Z Wed Jul 27 2022 Issued: 1559Z Tue Jul 26 2022 Forecaster: WEISS



AND TAILeast 40% MRGL: At Least 5% MRGL: At Least 5% MRGL: At Least 5% MRGL at Least 5% MRG

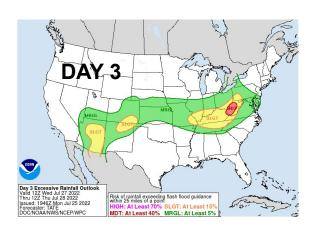
HIGH: At Least 70% SLGT: At Least 159
MDT: At Least 40% MRGL: At Least 5%

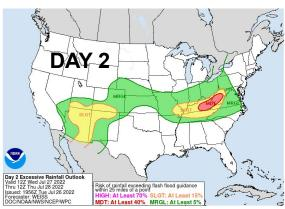
- This was for the day <u>before</u> the extreme KY event
- This shows that there was already significant concern about flooding in this area the previous day
- The soils in the area of interest were already close to saturation when the "main event" occurred on the night of 7/27 into 7/28

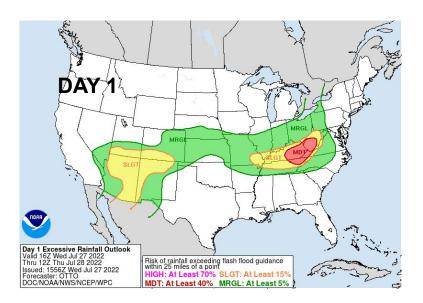


### WPC Days 1-3 Excessive Rainfall Outlooks July 27-28









- The potential for a significant event somewhere in the Appalachian region on the day being examined was noted by WPC at Day 3
- The higher-end threat over eastern KY was clear by Day 2, although this appeared to be as much due to antecedent soil conditions and terrain impacts as due to concern about an extreme rainfall event (FFG was extremely low)

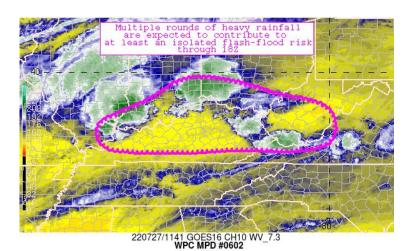


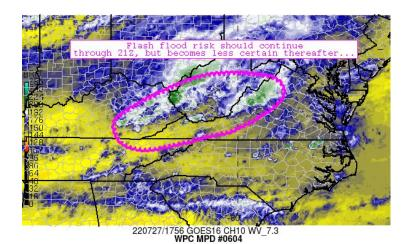
### WPC Mesoscale Precip Discussions July 26-27

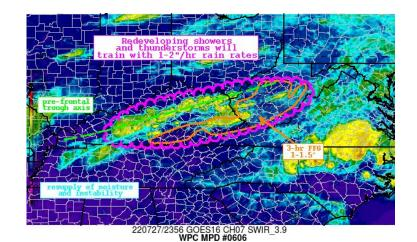




RAP32 SB CAPE 220727/0600f002 RAP32 PRECIP WATER 220727/0600f002 RAP32 850 MB WINDS 220727/0600f000 WPC MPD #0601



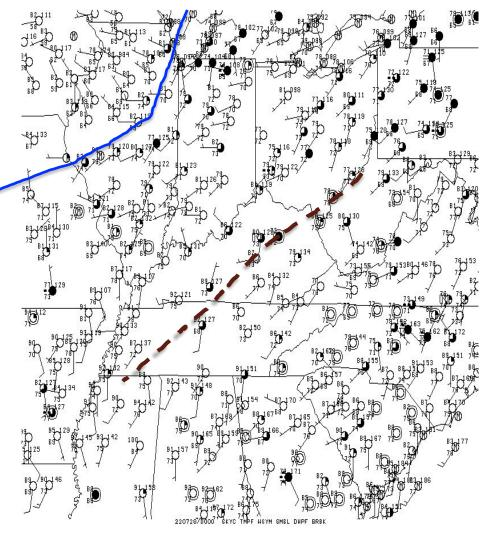




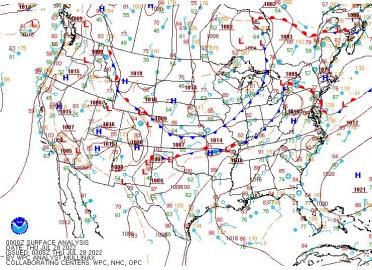


#### 00Z 7/28/22 Surface Analysis





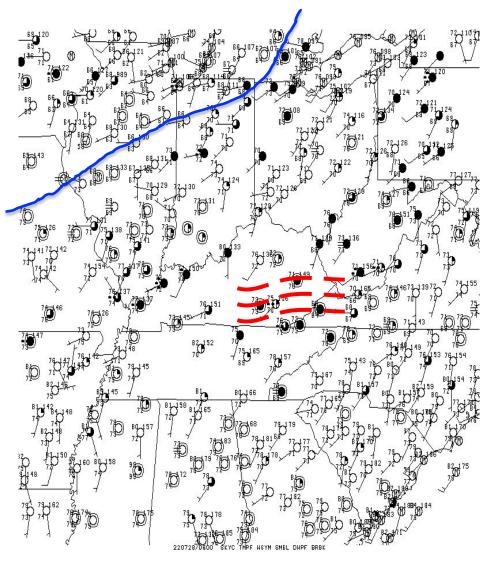
 A surface trough was situated SW-NE across central KY



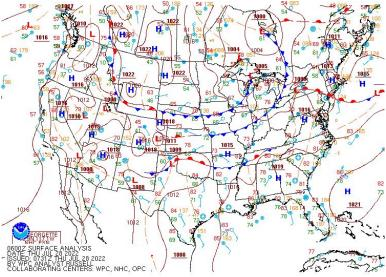


### 06Z 7/28/22 Surface Analysis






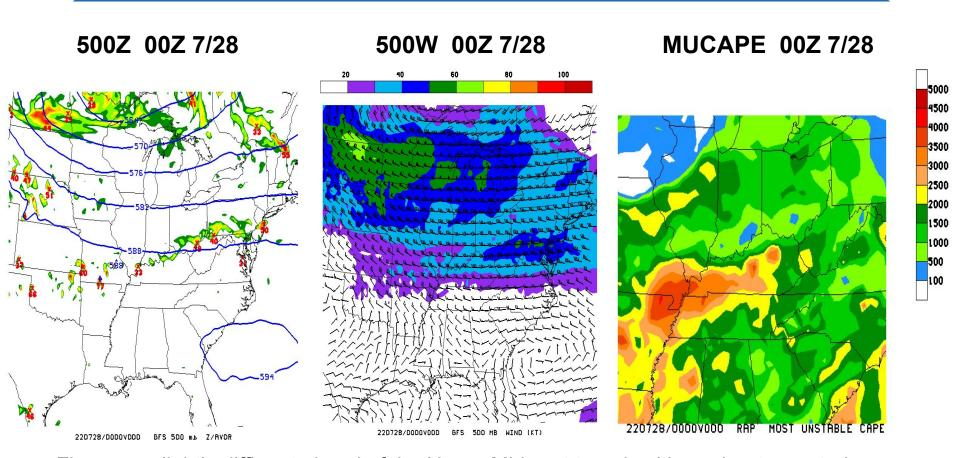
- Very difficult to identify any surface features across eastern KY at 06Z
- The remnant sfc trough feature might have still been in place over eastern KY, but it's tough to identify





#### 500-hPa and CAPE Analyses





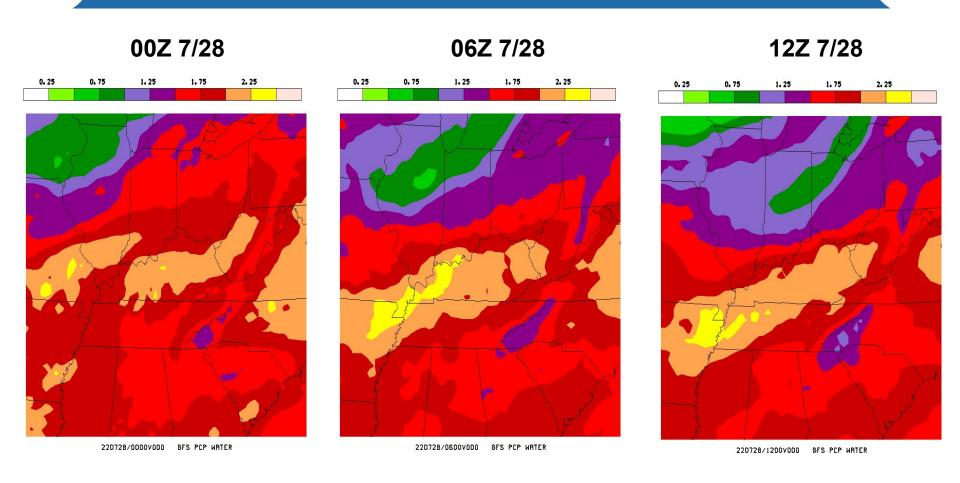
- Flow was slightly diffluent ahead of the Upper Midwest trough with moderate westerly mid-level flow
- Significant instability was available to the west / southwest of the zone of interest







#### **GFS PW Analyses**

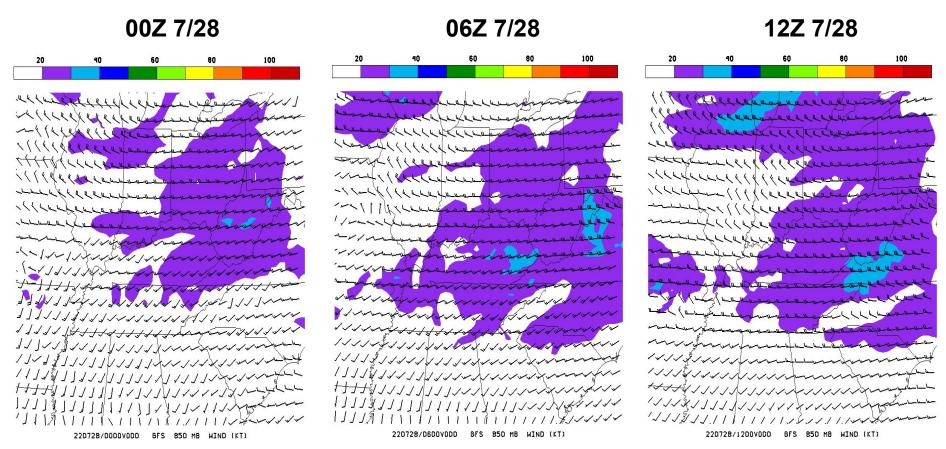


There was a constant source of high PW air in that SW-NE axis across KY ahead of the surface trough





#### **GFS 850-hPa Wind Analyses**

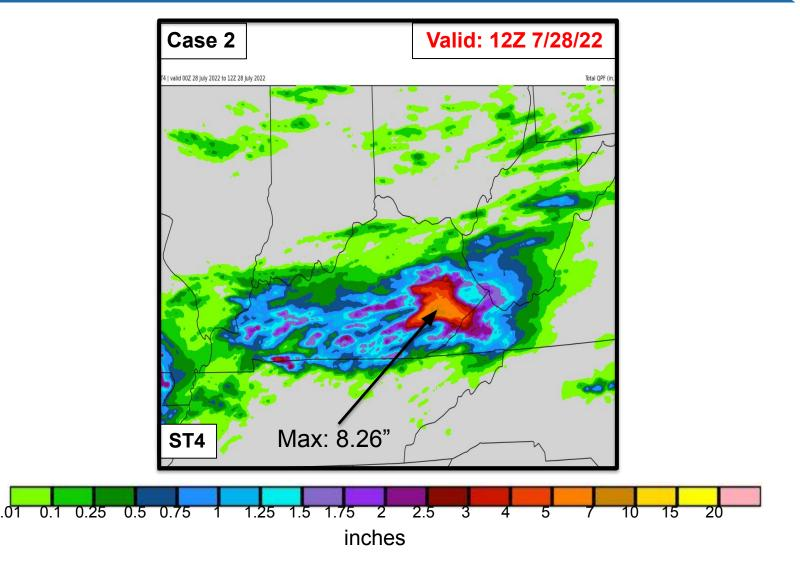


- Low-level jet (LLJ) increased after 00Z and was parallel to the low-level boundary, suggesting potential training; there was also likely interaction with terrain
- LLJ veered during the night, but some modest speed and directional convergence was implied over eastern KY at 00 and 06Z



### 12-h Accumulated Precipitation

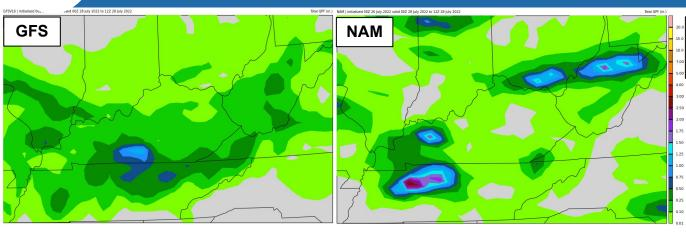






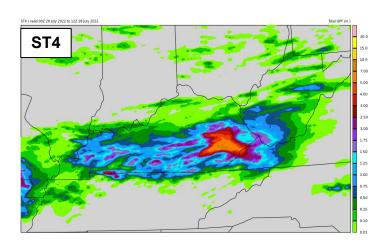






Initialized: 00Z 7/26/22 Valid: 12Z 7/28/22 (F060)

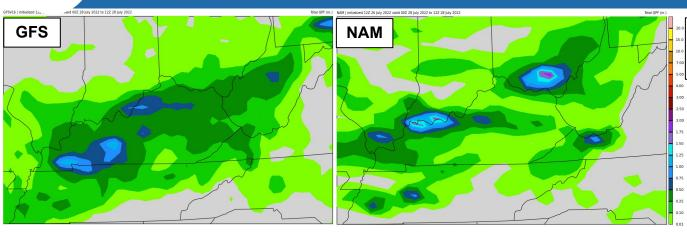
- GFS and NAM forecasted some moderate and somewhat localized precipitation in portions of the Appalachians into western KY
- Neither captured the large magnitude and extent of the analysis precipitation
- Neither focused the heaviest precipitation in eastern KY





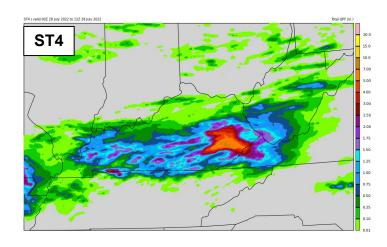






Initialized: 12Z 7/26/22 Valid: 12Z 7/28/22 (F048)

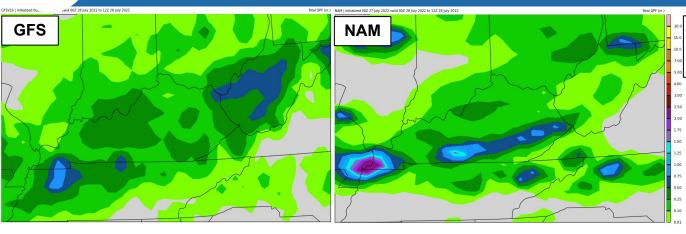
- Both models increased the precipitation extent and focused the heaviest precipitation closer to the Ohio Valley
- The GFS had the largest swath of >.25 inch precipitation (dark green contour)





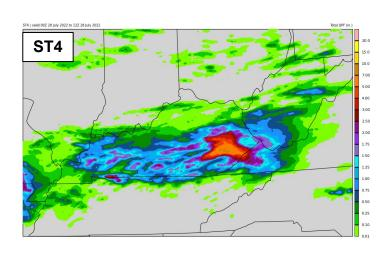






Initialized: 00Z 7/27/22 Valid: 12Z 7/28/22 (F036)

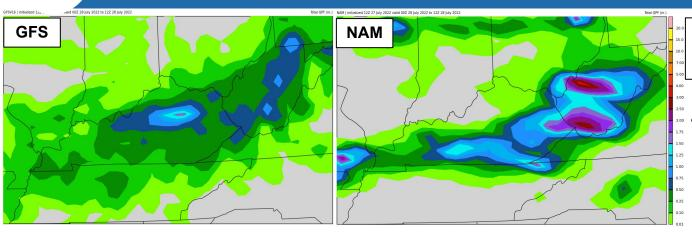
- Both models increased the magnitude of localized precipitation, shifting the heaviest precipitation farther south
- NAM indicated >2 inches of precipitation in far western KY and a large swath of >.5 inches of precipitation in south and southeastern KY





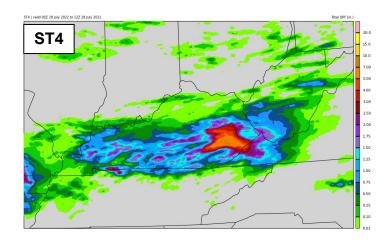






Initialized: 12Z 7/27/22 Valid: 12Z 7/28/22 (F024)

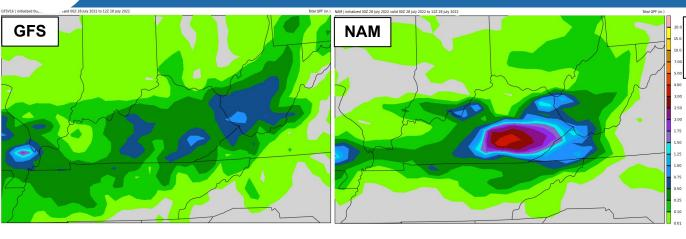
- Both models focused the heaviest precipitation in the east, toward the higher elevations, with some relative precipitation maxima in eastern KY
- Both models forecasted >.25 inches of precipitation over the majority of KY, but heavy precipitation was the most widespread in WV





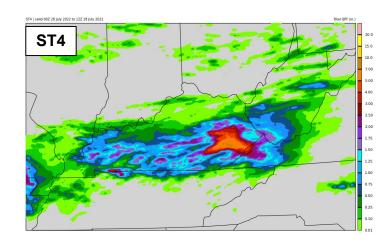






Initialized: 00Z 7/28/22 Valid: 12Z 7/28/22 (F012)

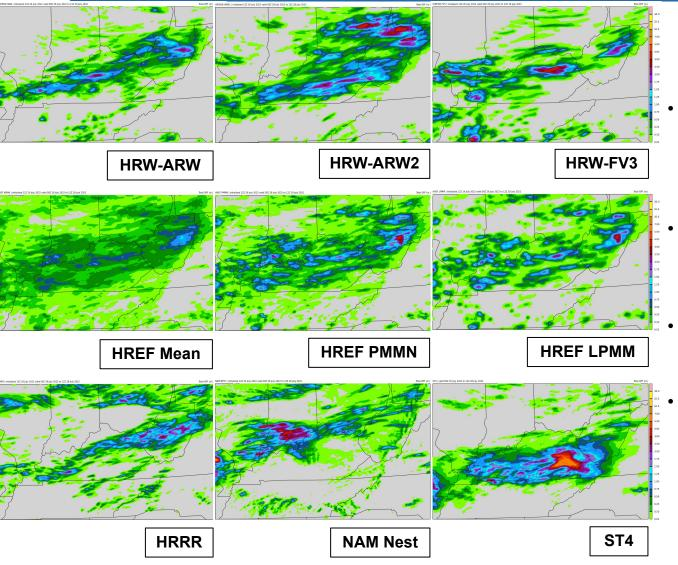
- NAM substantially increased precipitation over eastern KY, forecasting a 3.76 inch maximum
- GFS moved the heaviest precipitation southward, but did not correctly forecast the magnitude of either the widespread or localized heavy precipitation in southern KY





# RIC ADMINISTRATION TORR TORR

#### 12-h QPFs

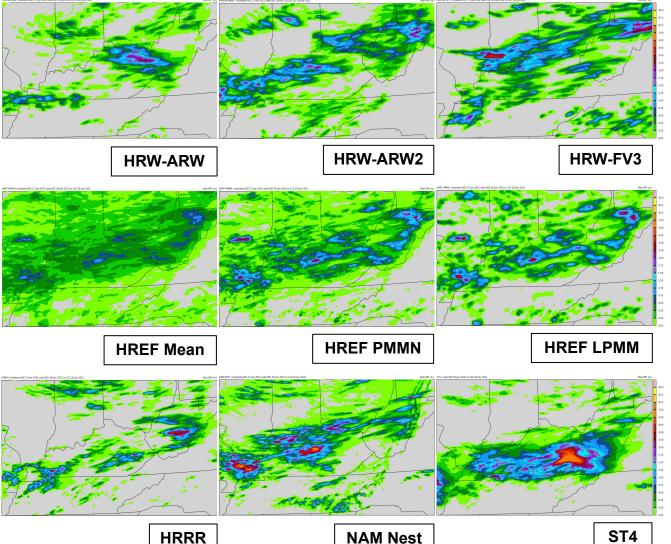


Initialized: 12Z 7/26/22 Valid: 12Z 7/28/22 (F048)

- High res. models forecasted heavy precipitation that was more scattered across the domain and less heavy compared to the analysis
- HREF output types had among the most widespread precipitation with the lowest maxima, particularly the Mean
- NAM Nest had the largest single region of >1 inch precipitation (none of it in KY)
- HRW-ARW2 best captured the large swath of heavy precipitation in southern KY





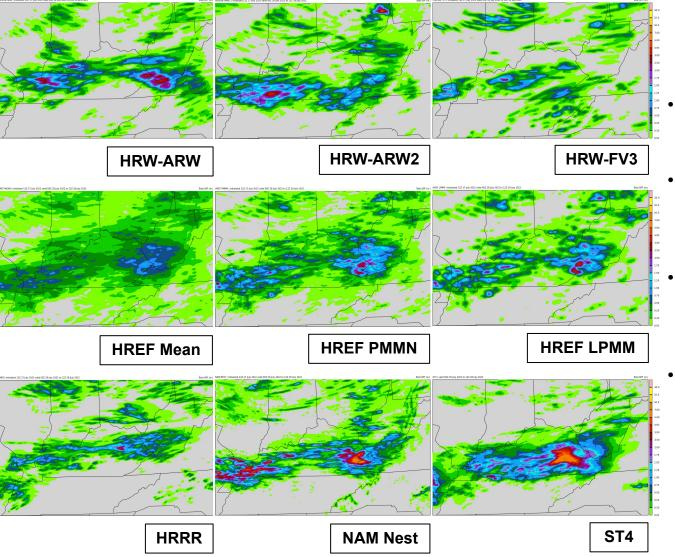


Initialized: 00Z 7/27/22 Valid: 12Z 7/28/22 (F036)

- Models continued to forecast mostly scattered heavy precipitation overall
- None of the models indicated widespread heavy precipitation across southern KY
- Some, like the NAM Nest and HRW-ARW, forecasted a large area of heavy precipitation elsewhere in KY





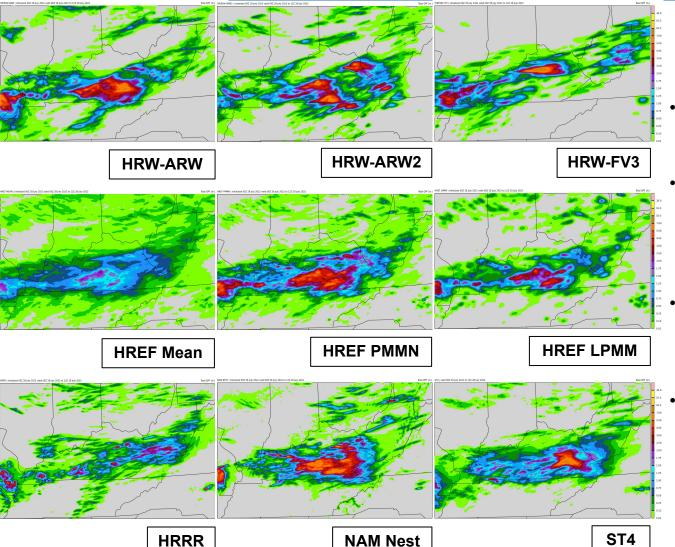


Initialized: 12Z 7/27/22 Valid: 12Z 7/28/22 (F024)

- Models overall shifted precipitation to southern KY across a ~zonally oriented area
- Most models forecasted two areas of heavy precipitation in eastern and western KY, with lighter precipitation in between
- Overall, the placement of the eastern area matched somewhat with analysis, but its magnitude did not
- Exception in the NAM Nest, which did capture the magnitude of the event in eastern KY (12.49 inch max)








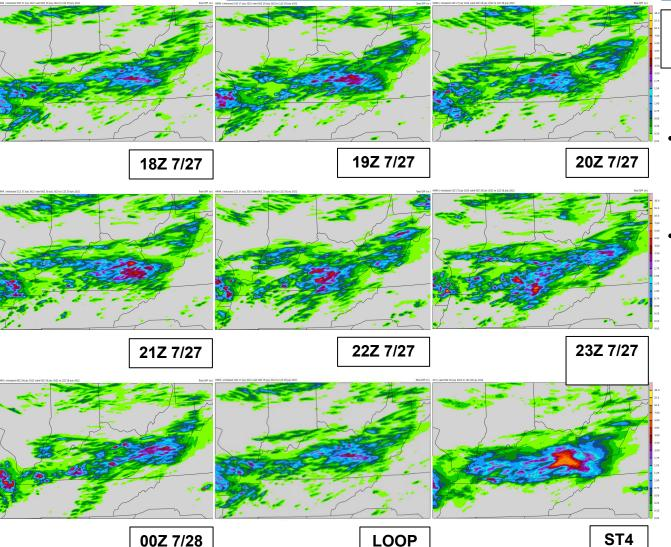
Initialized: 00Z 7/28/22 Valid: 12Z 7/28/22 (F012)

- Models substantially increased the magnitude of precipitation in southern KY overall
- The HRW-ARW and NAM Nest correctly forecasted large areas of very heavy precipitation in southeastern KY, but these areas were too large
- HREF placed similar areas of heavy precipitation too far west, but the PMMN correctly restored amplitude to the Mean
- HRRR was still too weak



#### HRRR Trends: 12-h QPFs





Init: 18Z 7/27 to 00Z 7/28/22 Valid: 12Z 7/28/22 (F012-018)

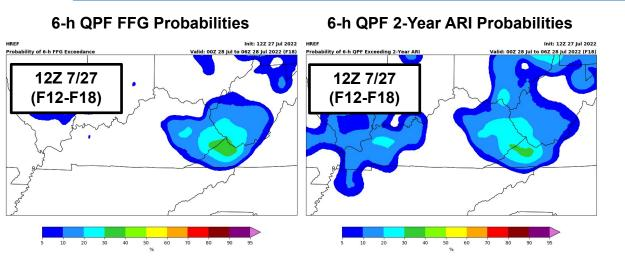
- Later HRRR cycles trended toward a correctly more intense precipitation feature in eastern KY from 18Z-21Z 7/27
- The same feature incorrectly trended southwestward from 21Z-23Z, and incorrectly weakened at 00Z 7/28.

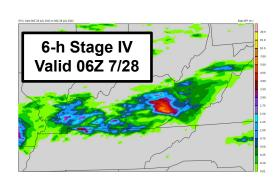


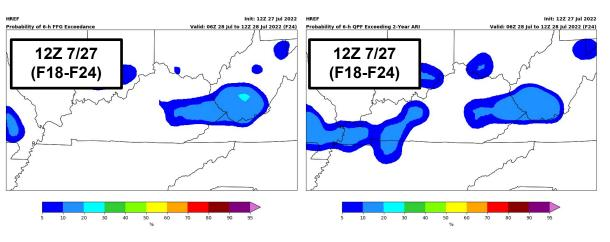


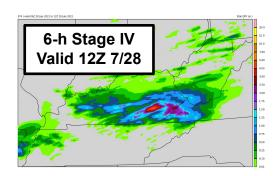
#### **HREF Probabilities Were Not Especially Useful**











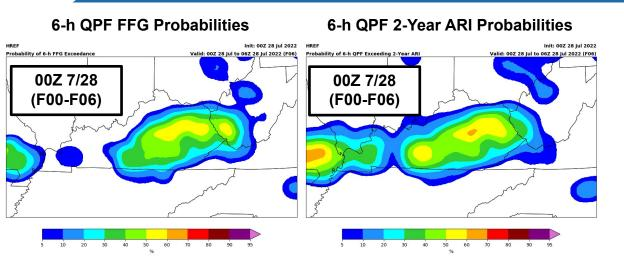
Probabilities in 12-24-h forecasts were not particularly notable

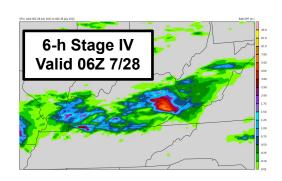
#### NATIONAL OCEANIC AND ATMOSPHERIC ADMINISTRATION

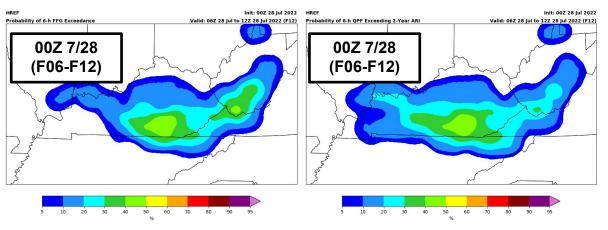



#### **Very Short-Term Forecasts Showed Some Signal**











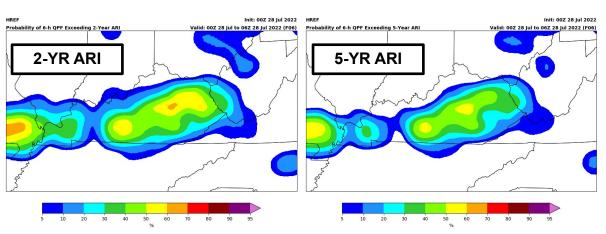
 As with the STL event, heavy rain began before these HREF forecasts would have been available

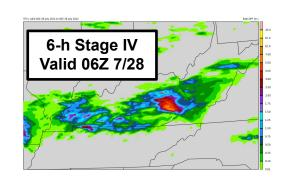


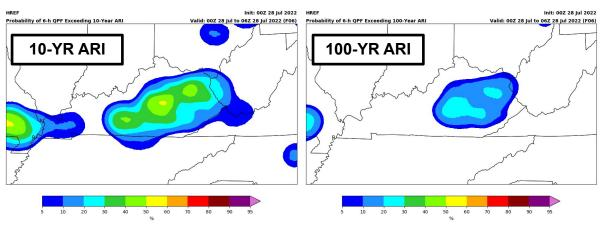
#### Very Short-Term Forecasts Showed Some Signal



00Z 7/28/2022 Cycle: Valid 00Z-06Z 7/28/22 (F06)





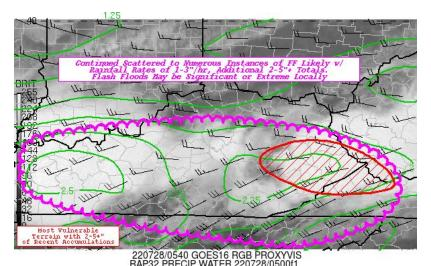


- PHREF ARI exceedance probabilities indicated a relatively good chance of a heavy rain event, but the probability maxima were displaced to the northwest of the observed maximum
- Again, with the heavy rain beginning before these HREF products would have been available, these forecasts likely had limited utility in messaging during the overnight hours



### One MPD of Note (Text Included Below)



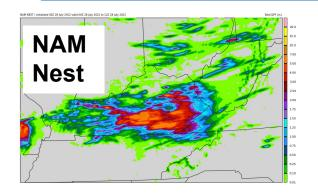


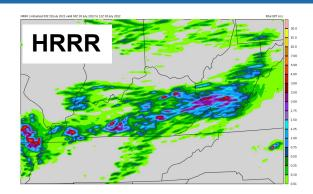
- "Continued scattered to numerous instances of flash flooding are likely with rainfall rates of 1-3"/hr supporting additional localized totals of 2-5"+. Some flash floods may be significant or extreme locally, given antecedent conditions."
- "The ARW and NAM-nest appear to have the best handle on ongoing convection with southern KY (and perhaps far northern Middle/East TN) having the best odds of realizing these additional amounts. More recent HRRR runs agree with this placement as well, though the HRRR is notably much more tempered with rainfall intensity overall (indicating localized totals of only ~1-2"). The ARW and NAM-nest magnitudes make more sense given what has occurred thus far, though the spatial extent of these indicated totals are likely a bit overdone."



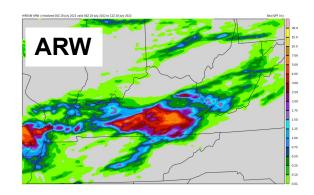
#### One MPD of Note (Text Included Below)







**00Z Cycles 7/28/22** 



"The ARW and NAM-nest appear to have the best handle on ongoing convection with southern KY (and perhaps far northern Middle/East TN) having the best odds of realizing these additional amounts. More recent HRRR runs agree with this placement as well, though the HRRR is notably much more tempered with rainfall intensity overall (indicating localized totals of only ~1-2"). The ARW and NAM-nest magnitudes make more sense given what has occurred thus far, though the spatial extent of these indicated totals are likely a bit overdone."



## July 2022 Flooding - Messaging from NWS Jackson



https://drive.google.com/drive/folders/1jrNVUN3NFrMDrpI3TPZvjKSJGBjZqzCp

- The main thing to note is that despite the Jackson NWS Office advertising the flash flood potential, none of our briefing packages on any updates that we made had any wording with "significant flash flooding threat is increasing".
- We talk about enhanced warning on the warning operations side, but what about during the watch side. We didn't use any stronger language to alert people to anticipate the signal for more dangerous/intense flash flooding.
  - Why!?
  - It just wasn't clear! We didn't have the confidence to elude to this being a highly impactful event - certainly not to the magnitude that the actual event unfolded



### July 2022 Flooding



https://www.weather.gov/jkl/July2022Flooding



### July 2022 Flooding

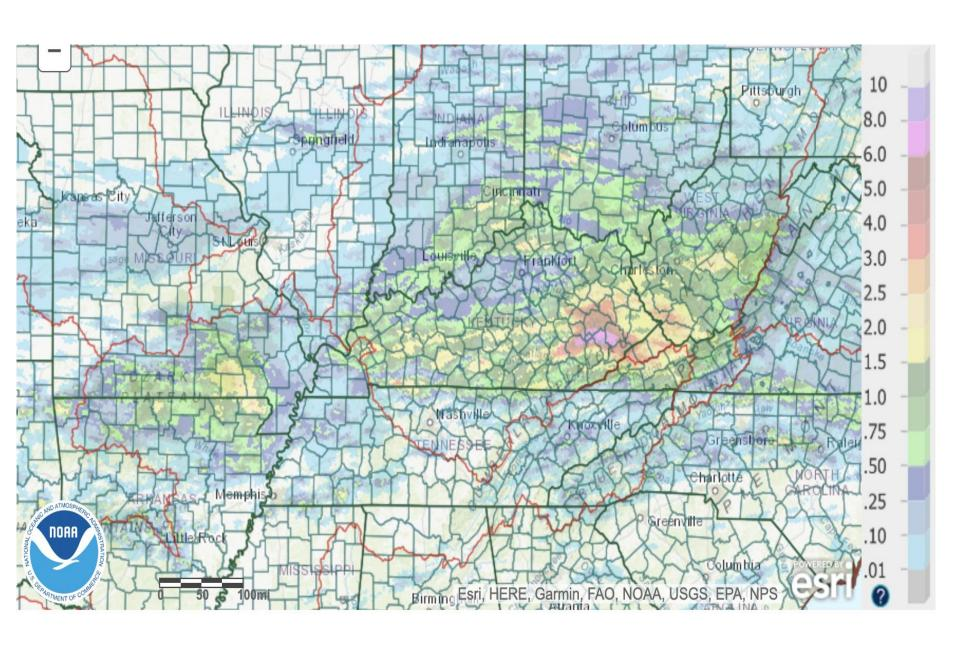


#### **Experimental Warn on Forecast (WoFS)...**

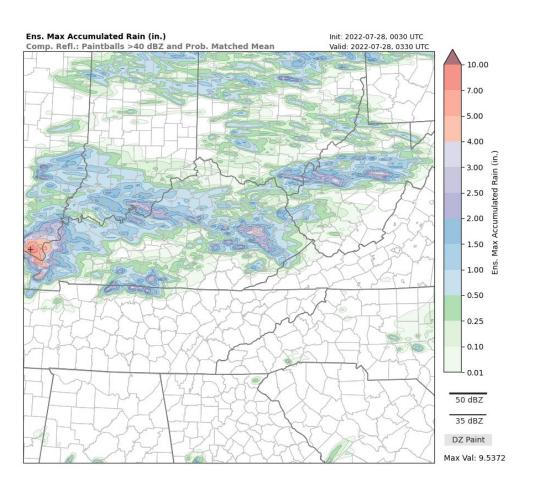
How did it do?

(Patrick Burke)

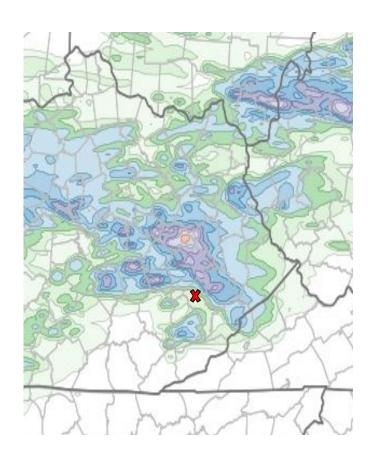
STAGE-IV Precip from water.weather.gov/precip, 24 hours ending 12Z on 28 July



#### Best WoFS signal we could find...



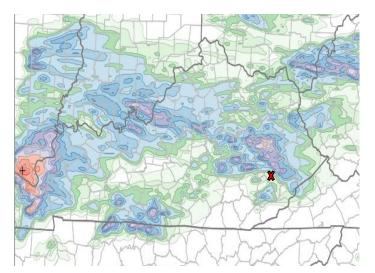
0030 Z WoFS run, Max percentile QPF valid 0030-0330 Z



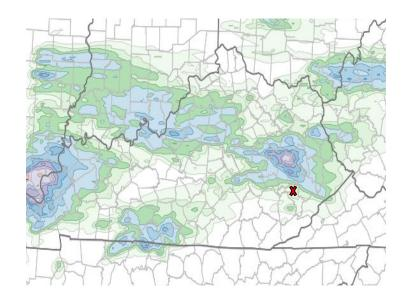
5 inch rain max located approx. 80 km north of the observed max at Hazard, KY.

#### 0030Z WoFS Run

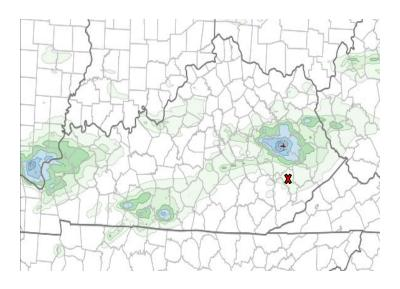
#### Max Percentile



90th Percentile



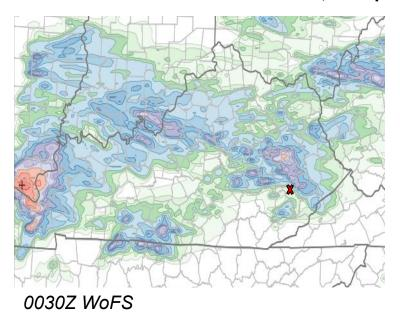
#### 50th Percentile

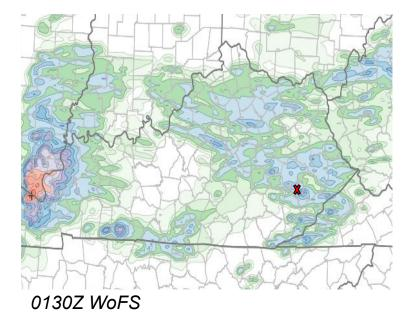


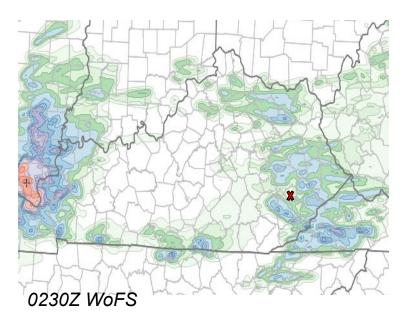
Although WoFS was hitting western KY harder, at least this 0030Z run had some bolstered signal over eastern KY, if still displaced from the actual event.

The tiny black crosshair on the 50th percentile plot means the spot 80km north of the event had the highest forecast QPF in the domain (2.60") for that product. (For other products the crosshair was in western KY)

#### 3-hour accumulated forecast rainfall, max percentile

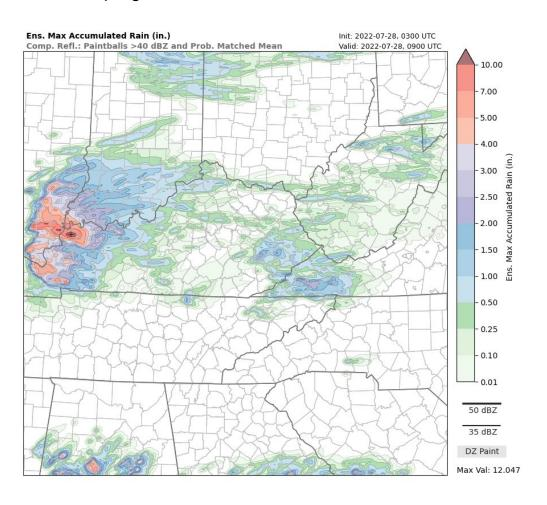




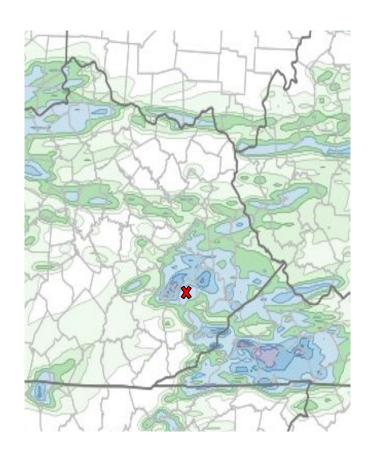


Unfortunately, even the displaced signal in the 0030Z run was not consistent across runs to have inspired any confidence in it.

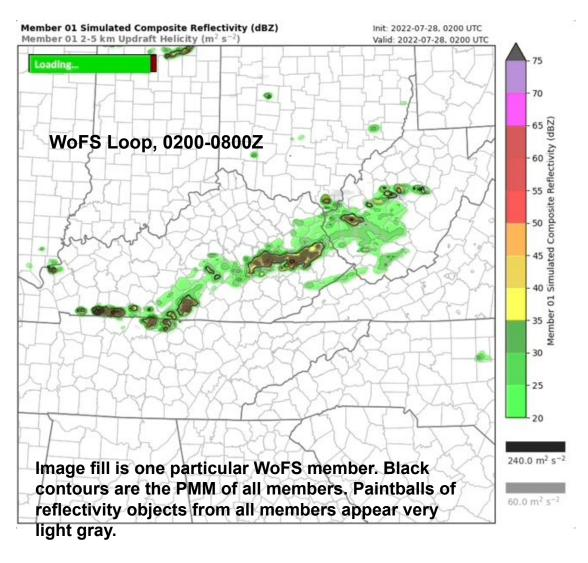
### By 0300Z, with the event in progress at Hazard, KY...



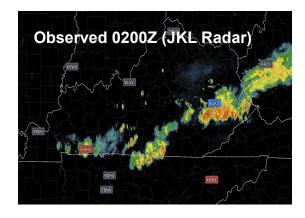
0300 Z WoFS run, Max percentile QPF valid 0300-0900 Z



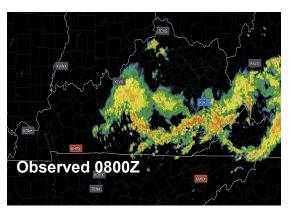
Small 2 inch rain in northwest Perry County. WoFS still failing to sustain the convection.



This is the 0200Z run ,when the fledgling MCS was already assimilated. But WoFS fails to hold it or anchor it or develop repeating convection.







### Conclusion...

Need to investigate why WoFS didn't predict the observed behavior even at zero lead time (across the board - no members did well)



## Bridging the Gap Understanding The Region We Serve



our mission at the NWS is to protect lives, property, and commerce. A key way to accomplish this is to understand the vulnerabilities of the communities that we serve.

If we know what our vulnerabilities and impacts are, we can find ways to provide better services and support.



## Vulnerabilities in East Kentucky ....to list a few



#### **ENVIRONMENTAL**

- Mountains and hills
  - Runoff/Headwaters
    - Flashy!
  - Where do you build in the mountains?
    - Where it's flat!
      - Floodplains
      - On top of old strip mines
- Mining operations
  - Sluice and retention ponds
  - Mountaintop removal
- Streams and rivers turn abruptly because of the nature of the geography





### Vulnerabilities in East Kentucky ...to list a few



#### INFRASTRUCTURE

- Lack of Cell Phone and Internet coverage
- Housing
  - Building codes
  - Mobile homes
- Water/Electric
  - Where it's running/located
  - Water Quality
- Roadways!!
  - Roads on mountain sides
  - Many culverts and bridges
  - One way into a community, and one way out.
- Limited access to speciality healthcare



## Vulnerabilities in East Kentucky ....to list a few



#### **SOCIO-ECONOMIC**

- Public Perception
- Poverty/low-income
  - Few high-paying jobs
- Lack of money in the communities
  - Low taxation
  - Less funding for the city/county
  - o ...schools
- Education Level
- Government Assistance
- Drugs/Mental Health

**Outdoor Tourism** 





# So What Can We Do About It? Serving Vulnerable Populations in East KY







# Off-Grid populations Serving Vulnerable Populations in East KY







# Taking A Grassroots Approach Serving Vulnerable Populations in East KY



### Thank you!

