



# FRANA

### Freezing Rain Accumulation National Analysis

Daniel D. Tripp<sup>1</sup>, Adam D. Werkema<sup>1</sup>, Heather D. Reeves<sup>1</sup>,Brian Barjenbruch<sup>2</sup>, Kris Sanders<sup>3</sup>, Kirstin Harnos<sup>5</sup>, James Corriea<sup>4,5</sup>

1OU CIWRO and NOAA/OAR/NSSL

<sup>2</sup>National Weather Service, Omaha, NE

<sup>3</sup>National Weather Service, Grand Junction, CO

<sup>4</sup>University of Colorado, CIRES, Boulder, CO

<sup>5</sup>NOAA/NCEP/Weather Prediction Center, College Park, MD

## How do we know how much ice fell for an event?

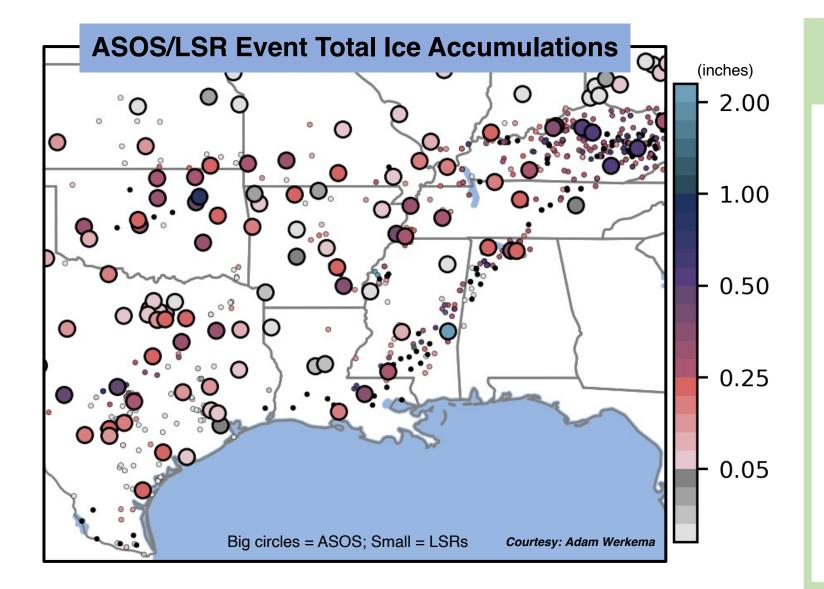


## **Verification Data**

#### **Current Products**

• ASOS Goodrich icing sensor

## How do we know how much ice fell for an event?

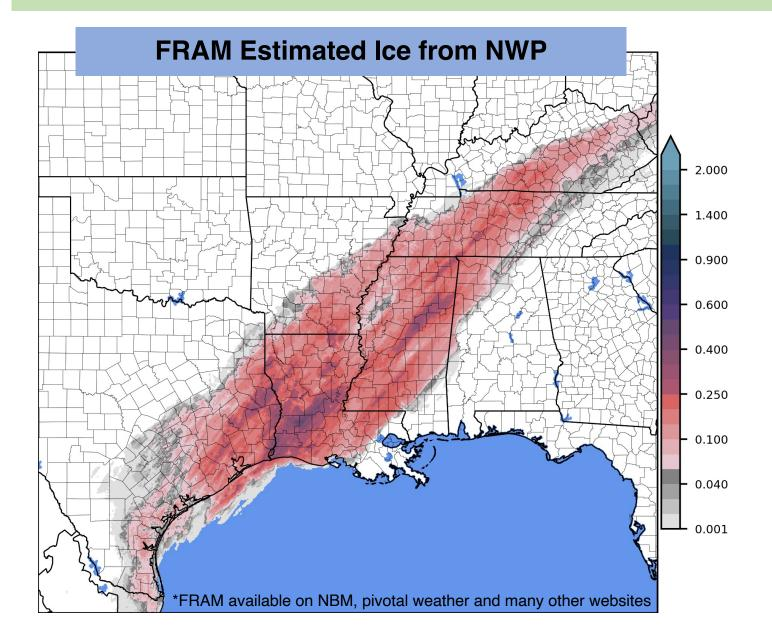


## **Verification Data**

#### **Current Products**

- ASOS Goodrich icing sensor
- Local Storm Reports (LSRs)/mPing

## How do we know how much ice fell for an event?

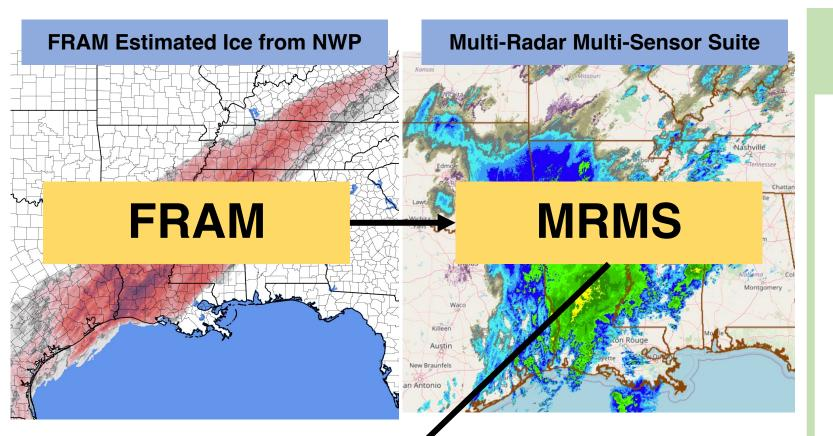


## **Verification Data**

#### **Current Products**

- ASOS Goodrich icing sensor
- Local Storm Reports (LSRs)/mPing
- Freezing Rain Accumulation Model (FRAM) on NWP

## **Freezing Rain Accumulation National Analysis**



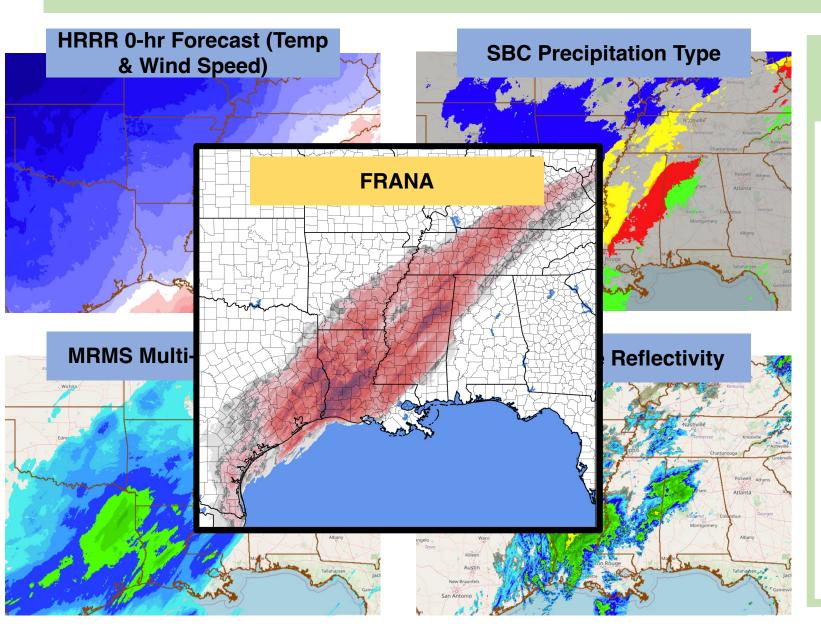
## MRMS Gridded Ice Analysis (FRANA)

## **Verification Data**

#### **Current Products**

- ASOS Goodrich icing sensor
- Local Storm Reports (LSRs)/mPing
- Freezing Rain Accumulation Model (FRAM) on NWP

## **Freezing Rain Accumulation National Analysis**



## **Verification Data**

### **Current Products**

- ASOS Goodrich icing sensor
- Local Storm Reports (LSRs)/mPing
- Freezing Rain Accumulation Model (FRAM) on NWP

### New Product

- FRANA
  - HRRR Model Analyses (0hr Fcast)
  - MRMS Precipitation (Multi-Sensor QPE)
  - Spectral-Bin Classifier (SBC)
    Precipitation Type
  - MRMS Base Reflectivity 1-hr Max

## MRMS

### **Technical Specifications**

#### **Temporal Resolution**

- Some radar products update every 2
  minutes
- Other products update hourly

### Input Data Fields

#### Multi-Sensor QPE (MSQPE)

- Hourly Product
- Radar
- Prism Climatology
- HRRR/RAP 1hr fcast Blend
- Evaporation Correction
- Rain Gauge Correction

#### **Base Reflectivity 1-hr Max**

- Hourly product
- Max reflectivity in the base scans from the previous hour

#### **Spectral Bin Classifier (SBC)**

- Hourly product
- Bin-microphysics model that diagnoses precipitation type at the surface

#### <u>MRMS – NWP</u>

- HRRR/RAP Analyses
- 10-meter wind speed
- 2-meter wetbulb temperature
- As new NWP becomes operational, MRMS fields will update to the new data streams

#### Horizontal Grid Resolution: 1 km

**Domain:** CONUS

### FRANA

#### Temporal Resolution: Hourly

Grid Resolution: 1 km MRMS grid

#### **Output fields**

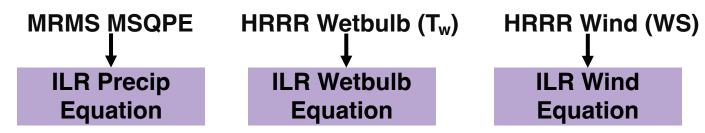
- FRAM Flat Ice Accumulations
- FRAM Radial Ice Accumulations
- Trace ice is declared numerically as (0.001 inches)

## **Ice Accumulation Math**

### Freezing Rain Accumulation Model (FRAM)

A linear regression model that ingest precipitation rate, wetbulb temperature, and wind speed. See <u>Sanders and Barjenbruch 2016</u> for the full equations.

1. Solve for an Ice-liquid ratio (ILR) for each variable



2. Calculate final ILR by weighting each variable according to the weather.

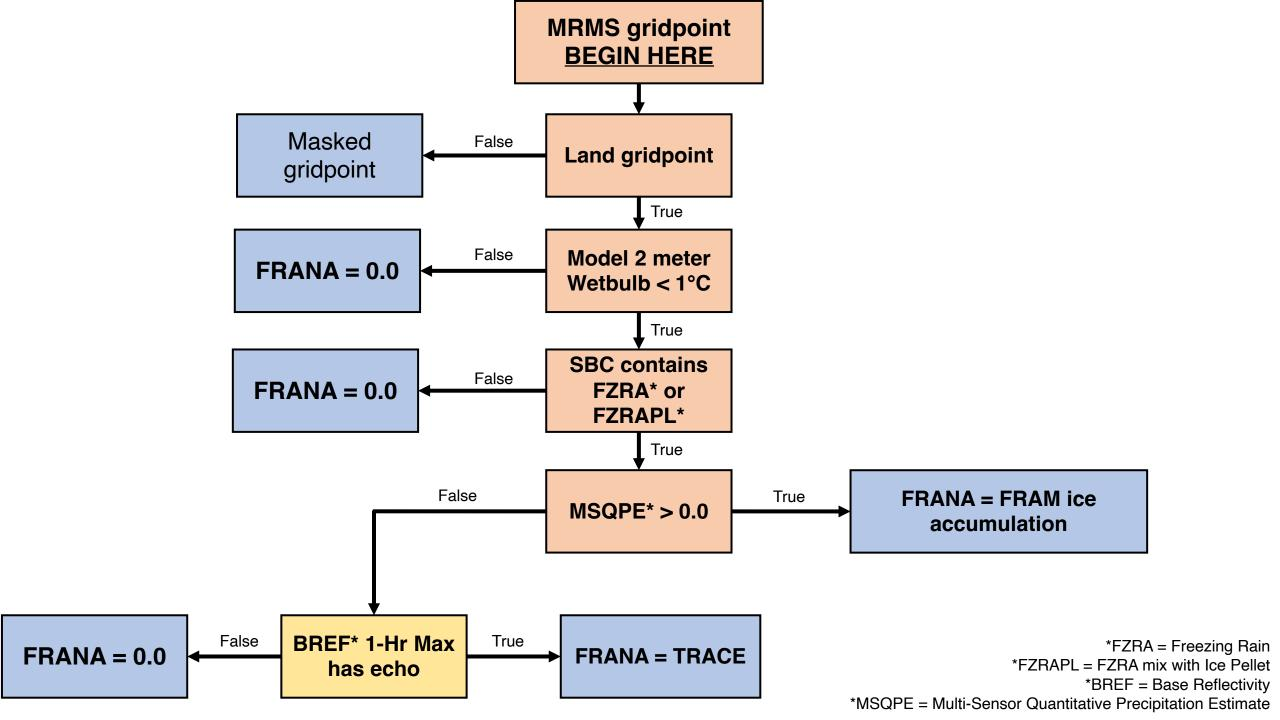
<b>Near Freezing Conditions (T<sub>w</sub> &gt; -0.35°C)</b> <i>ILR</i> = .7 <i>xILRPrecip</i> + .29 <i>xILRWetbulb</i> + .01 <i>ILRwind</i>	3. Final Ice Accumulation
Cold (T <sub>w</sub> ≤ -0.35°C) & Higher Wind (WS>12kts) ILR = .73xILRPrecip + .01xILRWetbulb + .26ILRwind	Flat Ice = ILR x MSQPE Radial Ice = Flat Ice x 0.394
Cold (T <sub>w</sub> ≤ -0.35°C) & Lower Wind (WS≤12kts) ILR = .79xILRPrecip + .20xILRWetbulb + .01ILRwind	

### **Trace Ice**

Trace ice is only declared when all of these conditions are true:

- 1. The model 2-m wetbulb is less than 1°C
- 2. The SBC precipitation type suggest freezing rain or a mix (e.g. refreezing)
- 3. MSQPE = 0.0
- 4. MRMS base reflectivity has had echo within the past hour.

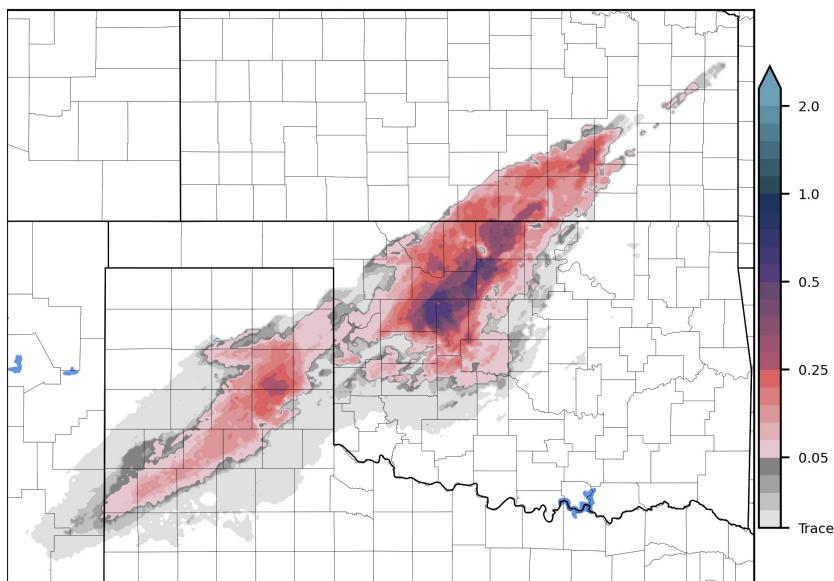
Trace ice is numerically represented as 0.001 inches of ice in the grids for accumulation purposes.



Flat 27hr Total Valid: (Sun) Nov 26, 2023 08 UTC

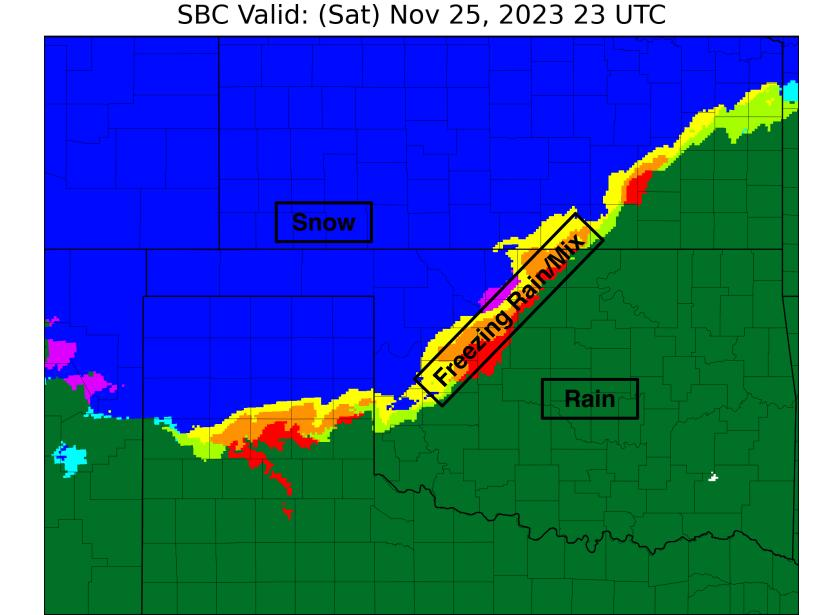
Thanks to NWS WFO's for reaching out to us! Your feedback on this event helped us identify problems and make changes to FRANA.

**NWS Feedback:** Footprint looks reasonable but the magnitude of the ice accumulations looks high.



### **Event Details**

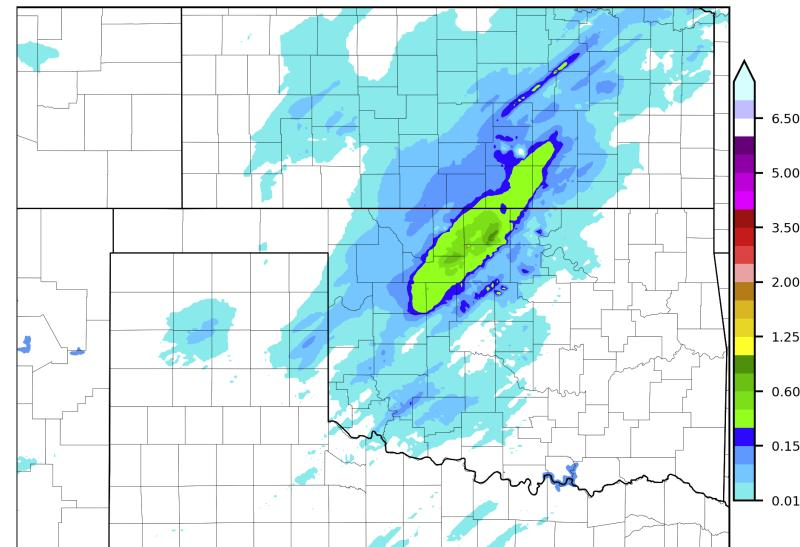
- This event had a transition zone from rain to snow in the SBC
- Gauges were freezing up and unable to correct the QPE



### **Event Details**

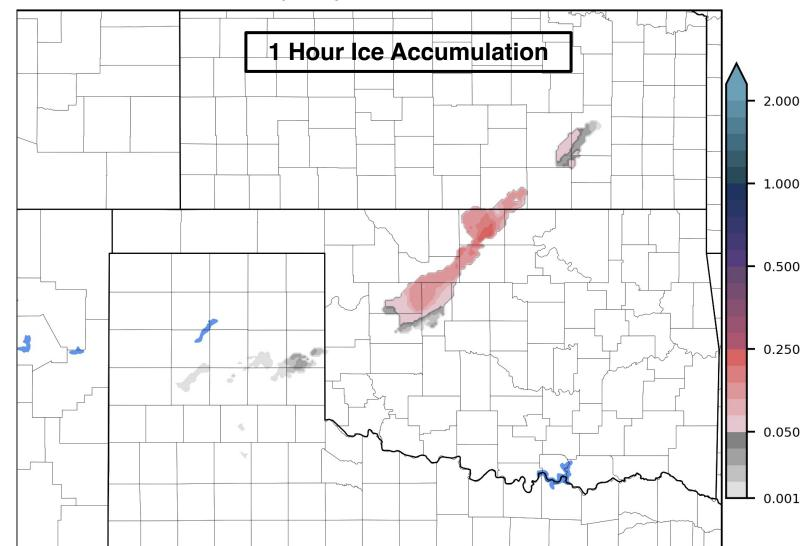
- This event had a transition zone from rain to snow in the SBC
- Gauges were freezing up and unable to correct the QPE
- Radar estimates of liquid were too high (likely due to bright-banding and poor Z-R or Z-S relationships in this area)
- The yellow bullseye (1 in/hr) is due to a new wind farm. The MRMS team has to manually add those locations to the grids (in progress).

### Pass 1 Valid: (Sat) Nov 25, 2023 23 UTC



### **Event Details**

- This event had a transition zone from rain to snow in the SBC
- Gauges were freezing up and unable to correct the QPE
- Radar estimates of liquid were too high (likely due to bright-banding and poor Z-R or Z-S relationships in this area)
- The yellow bullseye (1 in/hr) is due to a new wind farm. The MRMS team has to manually add those locations to the grids (in progress).
- FRAM was producing ILR's of roughly 0.3, but because of the overwhelming QPE, the hourly ice accumulation rates were close to 0.25 inches/hour (e.g. too high)



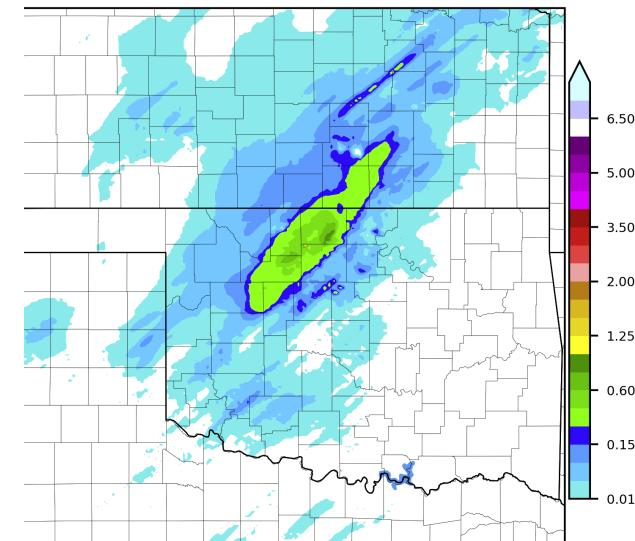
#### FRANA Valid: (Sat) Nov 25, 2023 23 UTC

### Capping the 1hr precipitation rates

- Liquid precipitation rates will be capped at 0.15 inches/hour. When rates exceed 0.15 in/hr, a fraction is maintained so gradients in the QPE field can still percolate to FRANA.
- The cap of 0.15 in/hr is based off of the 3-year ASOS archive from this study as well as the ASOS archive that Brian Barjenbruch and Kris Sanders used to develop FRAM. This threshold was the 99<sup>th</sup> percentile for liquid precip rates in the archive.

Before capping	After capping
0.12	0.12
0.15	0.15
0.2	0.18
0.3	0.195
0.35	0.202
0.4	0.21
0.45	0.217
0.5	0.225
0.55	0.232
0.6	0.24
0.65	0.247
0.7	0.255
0.75	0.262
0.8	0.27
0.9	0.285
1.0	0.3

### Valid: (Sat) Nov 25, 2023 23 UTC



#### How will this affect FRANA's performance?

#### Q: What about convective freezing rain?

A: Convective freezing rain is rare. But if it does happen this winter, FRANA <u>may</u> underestimate ice accumulations during convective freezing rain. **NWS Forecasters:** If you see an event this winter that is convective freezing rain, please report it to us so we can look into it.

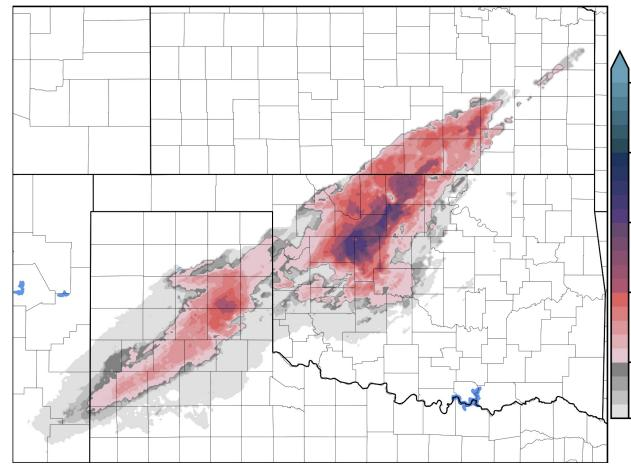
#### <u>Q: How will this affect FRANA during regular/light freezing rain</u> events?

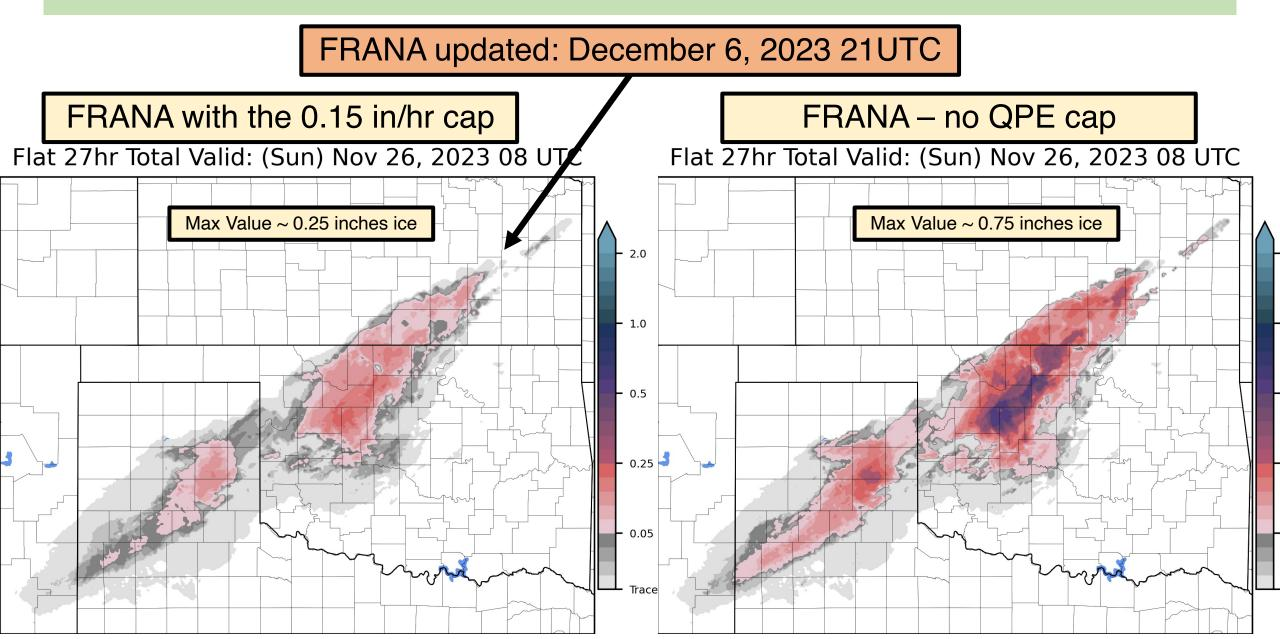
A: The median liquid precip rate for freezing rain is 0.05 inches/hour. As long as liquid rates stay below 0.15 in/hr, there will be no cap imposed on these events. **NWS Forecasters:** If you see evidence of bright-banding in an event, please report it to us so we can look into it.

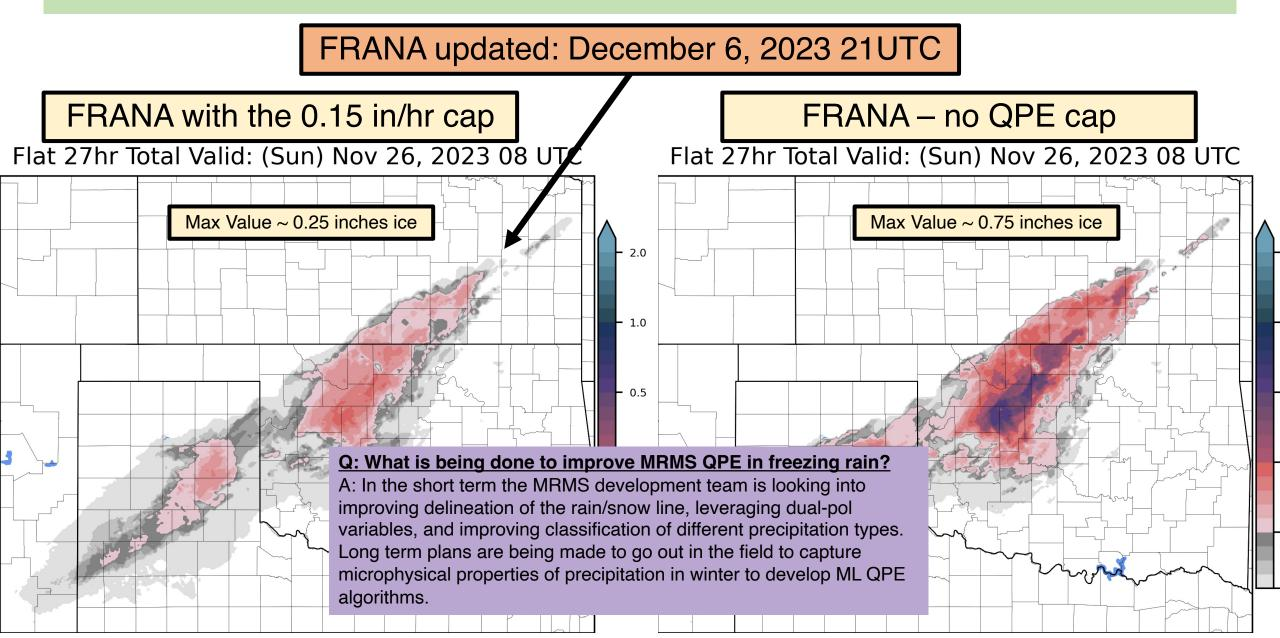
#### **Q: How will this affect FRANA's footprint?**

A: No changes will occur to the footprint. The cap will just reduce the magnitude of the ice accumulations when the QPE runs hot.

#### Flat 27hr Total Valid: (Sun) Nov 26, 2023 08 UTC



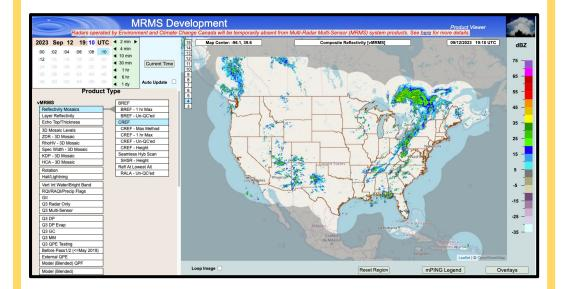




## How can I access FRANA this winter?

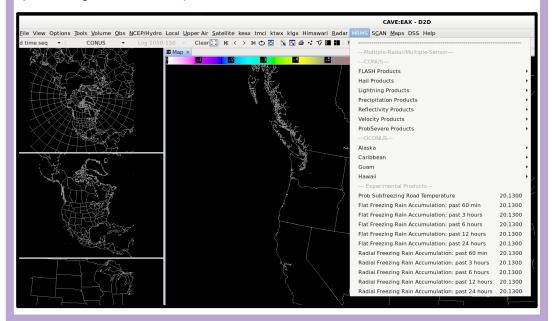
### vMRMS Web Viewer (noaa.gov IP address only)

This is an experimental MRMS viewer hosted by NSSL. The product can be found under the tab "FRANA". Link: <u>https://mrms-dev.nssl.noaa.gov/qvs/vmrms/viewer/</u>



### **AWIPS Live Data (LDM)**

**NWS Forecasters:** These grids can be ingested into AWIPS at your office. In AWIPS, this will be at the bottom of the MRMS menu (see picture). If you are missing data, contact your regional headquarters for assistance.



## How can I provide feedback?

### **Google Feedback Form**

Find something weird, really cool, or egregiously bad in FRANA? Let us know! You can contact us directly or fill out the google form below.

#### **Google Reporting Form:**

https://forms.gle/TTgZ6oMhpKjUCC8H7

#### **CIWRO/NSSL FRANA Developer Team**

Daniel Tripp – <u>Daniel.Tripp@noaa.gov</u> Heather Reeves – <u>Heather.Reeves@noaa.gov</u> Adam Werkema – <u>Adam.Werkema@noaa.gov</u>

#### **Product Description Document**

https://docs.google.com/document/d/1pjJaKhQJZPbcndUW8R c7IVRC2LBrcNl6jeWb-Pz-6Ts/edit?usp=sharing

### **WWE Forecaster Focus Groups**

#### **NWS Employees Only**

If you use FRANA over the winter, we would appreciate your participation in a focus group that is being hosted in the 2023-2024 Winter Weather Experiment (WWE). If you are interested in participating, please reach out to the WWE coordinators for more details.

#### **WWE Facilitator**

Massey Bartolini – <u>Massey.Bartolini@noaa.gov</u>