



The Rapid Refresh Forecast System Version 1

Ben Blake¹²

on behalf of the wider RRFS development team that includes many developers across EMC, GSL, NSSL, GFDL, NCAR, DTC, and our academic partners

¹SAIC ²NOAA/NWS/NCEP/EMC

Winter Weather Experiment Presentation December 19, 2023

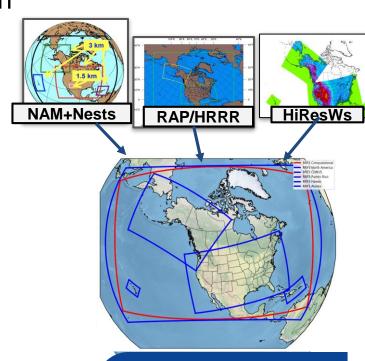


Rapid Refresh Forecast System (RRFS)



A UFS Application

- FV3 dynamical core <u>Limited Area Model</u>
- Hourly updated
- 3 km grid spacing over North America
- 65 vertical layers
- Hybrid 3DEnVar assimilation (30 members)
- Includes Smoke & Dust
- Deterministic forecasts to at least 18h every hour, 60h every 6 hours
- Ensemble forecasts to 60h every 6 hours, with membership decreasing after 42h
 - 12 RRFS Members + 2 HRRR members(7 on-time + 7 t-6h)
- Targeting a mid 2025 implementation



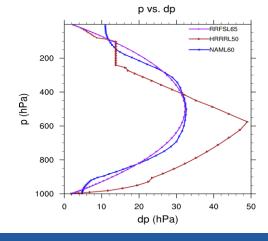
RRFSv1 Compute Domain (red)

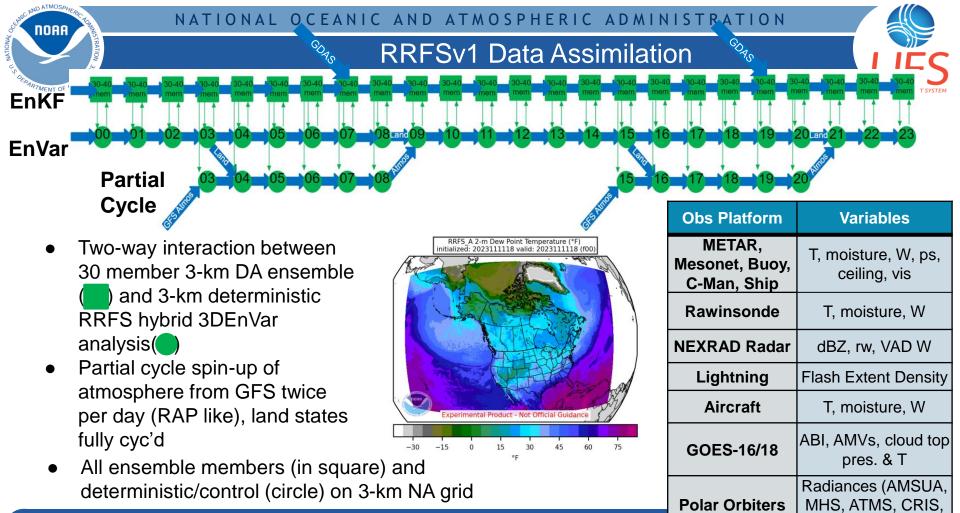


RRFS Physics and Vertical Resolution

Physics	SCHEME	REFERENCE		
PBL/Turbulence	MYNN-EDMF	Olson et al. (2019)		
Surface Layer	MYNN	Olson et al. (2021)		
Microphysics	Thompson-Eidhammer	Thompson and Eidhammer (2014)		
Climatological Aerosols	Thompson-Eidhammer	Thompson and Eidhammer (2014)		
Smoke and Dust	RAVE fire data, FENGSA scheme for dust	Ahmadov et al., Freitas et al., 2010		
Shallow Convection	MYNN-EDMF	Olson et al. (2019) Angevine et al. (2020)		
Deep Convection	Grell-Freitas	Grell and Freitas (2014)		
Gravity Wave Physics	Small Scale and Turbulent Orographic Gravity-Wave & Form Drag	Beljaars et al. (2004) Tsiringakis et al. (2017) Toy et al. (2021)		
Land Model	RUC LSM	Smirnova et al. (1997, 2000, 2016)		
Large Lakes	FVCOM	Fujisaki-Manome et al. (2020)		
Small Lakes	CLM Lake	Subin et al. (2012), Mallard et al. (2015), Benjamin et al. (2022)		
Long and Short Wave Radiation	RRTMG	lacono et al. (2008), Mlawer (1997)		

Parameter	RRFS	HRRRv4	NAMv4	
Number of levels	65	50	60	
Lowest level (m)	8	8	20	
Top (hPa)	2	20	2	





IASI, SSMIS)

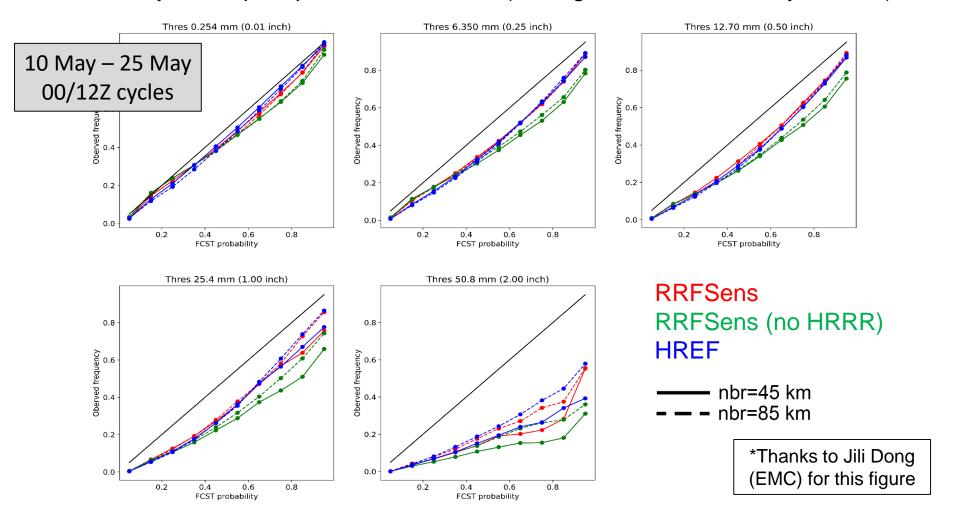


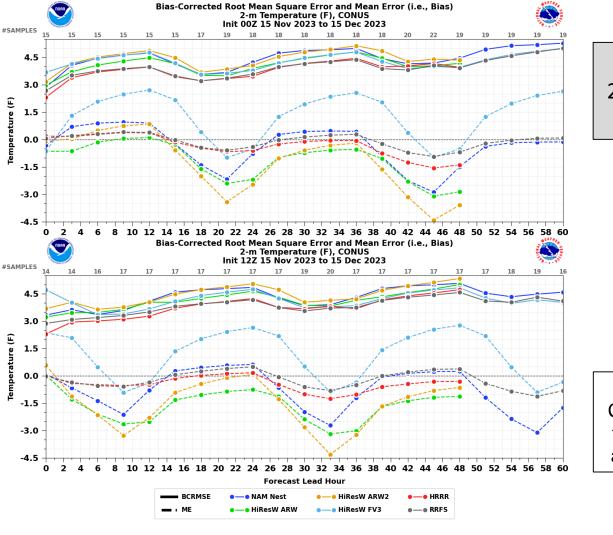
RRFSv1 Ensemble Design



* SPP	Microphysics	<u>PBL</u>	Sfc Layer	<u>LSM</u>	Convection	IC/LBC
# fixed parameter pert						
mem1 (control)	Thompson	MYNN	MYNN	RUC	G-F deep	RRFS hybrid/GFS
mem2	Thompson*	TKE-EDMF	GFS	RUC*	G-F dp*+sh	RRFS enkf1/GEFSm1
mem3	Thompson*	MYNN*	MYNN*	RUC*	saSAS deep	RRFS enkf2/GEFSm2
mem4	NSSL#	MYNN*	MYNN*	RUC*	G-F deep*	RRFS enkf3/GEFSm3
mem5	NSSL#	TKE-EDMF	GFS	RUC*	G-F dp*+sh	RRFS enkf4/GEFSm4
mem6	NSSL#	MYNN*	MYNN*	RUC*	saSAS deep	RRFS enkf5/GEFSm5
mem7 (HRRR)	Thompson	MYNN	MYNN	RUC	None	RAP
mem8 (mem1-6h)						
mem9 (mem2-6h)						
mem10 (mem3-6h)						
mem11 (mem4-6h)						
mem12 (mem5-6h)						
mem13 (mem6-6h)						
mem14 (mem7-6h)						

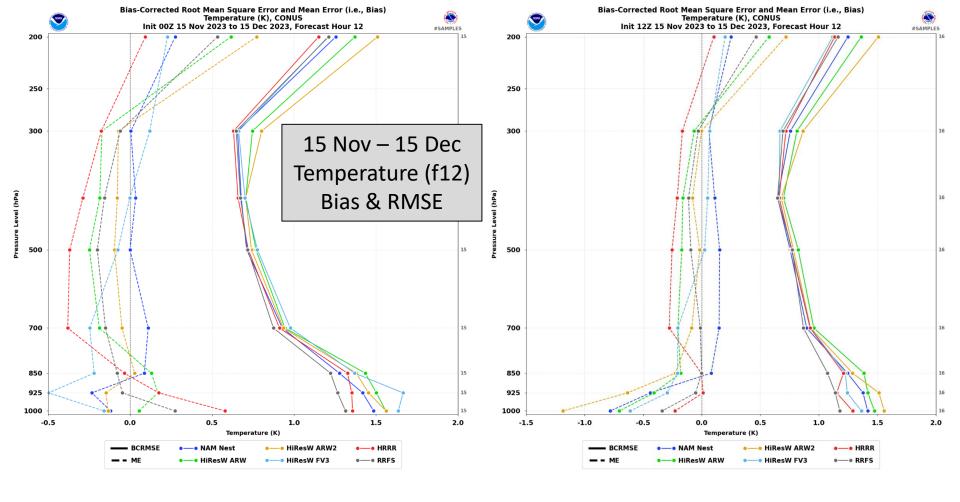
Reliability of 6hr precipitation with NMEP (averaged 6-36 hours every 6 hours)

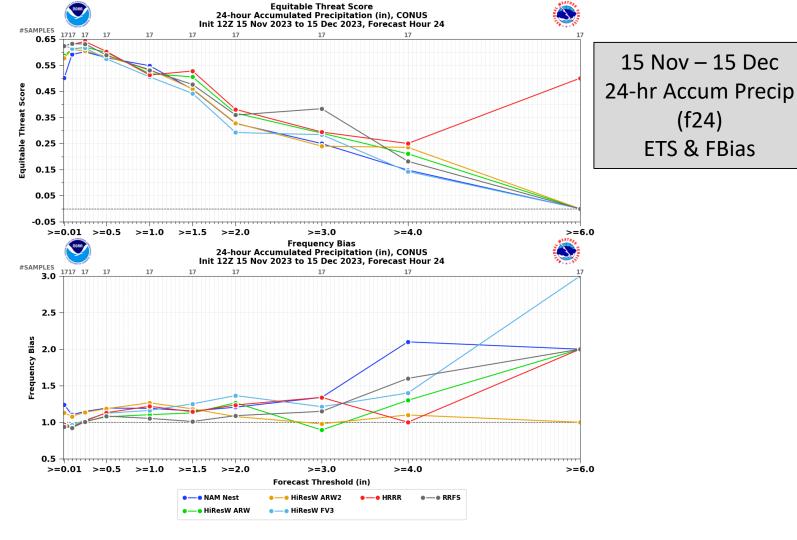




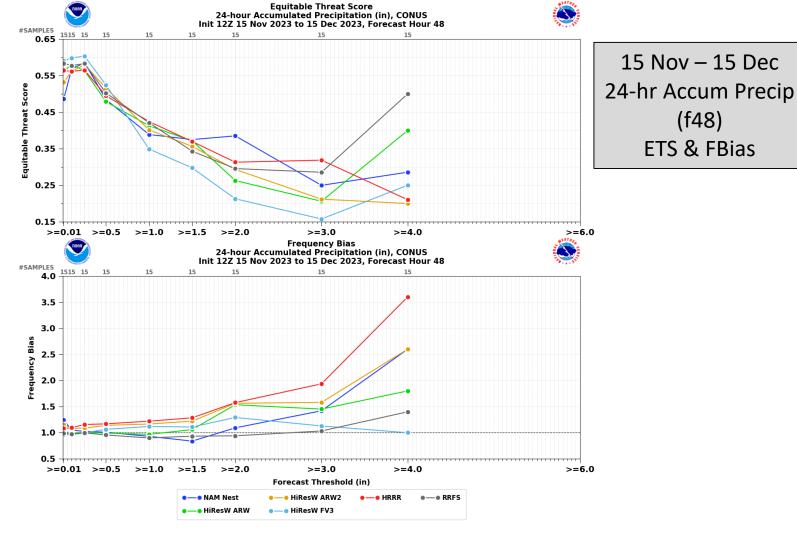
15 Nov – 15 Dec 2-m Temperature Bias & RMSE

*Thanks to Marcel Caron (EMC) for the figures on this slide and following slides

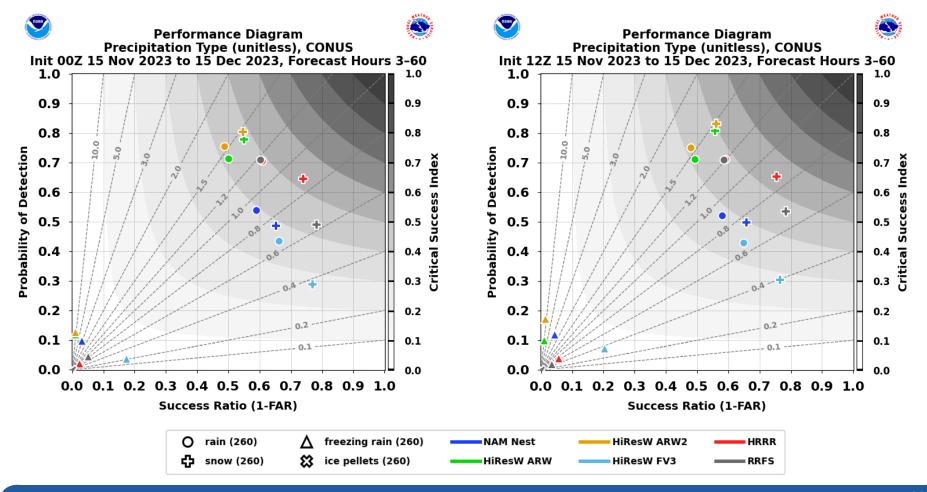




(f24)



(f48)





Now for some winter weather...



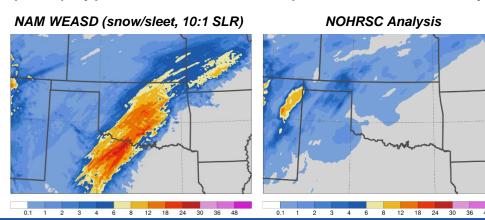




Winter Weather Parameters



- WEASD Water Equivalent of Accumulated Snow Depth (kg/m2)
 - Apply a snow-to-liquid ratio (SLR) to get inches of snow
 - A 10:1 SLR is not always representative leads to the overprediction of snowfall totals during events with marginal temps, and the underprediction of snowfall totals during events with very cold temps
 - Tallied by combining snow/sleet for events where sleet (low SLR) is the primary precip type, 10:1 WEASD maps show erroneously large snow totals



*Thanks to Alicia Bentley (EMC) for material on this slide



Winter Weather Parameters



- SNOD instantaneous snow depth (m)
 - Determined by the land surface model using a variable/effective SLR based on snow density
 - Accounts for warm ground, compacting, melting, and sublimation processes
 - EMC's MEG has advocated for users to look at accumulated SNOD (depth at fXX – depth at f00) as an alternative to 10:1 SLR WEASD
 - Accumulated SNOD works well, but can struggle in early/late season snow events with initially warmer soil (from Alicia Bentley, EMC)
- Note: There is a current issue with SNOD in RRFS being much too low. The RRFS development team is actively looking into it. Will show some recent material from Marc Chenard (WPC) at the end of this presentation.



Winter Weather Parameters

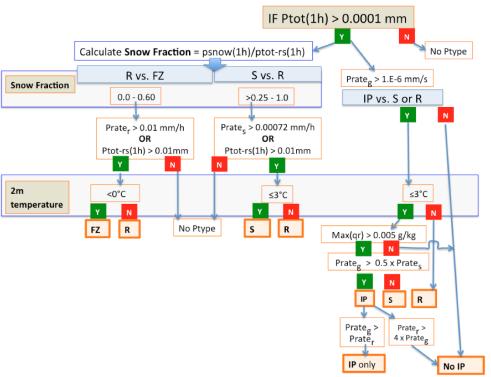


- ASNOW (RRFS/HRRR) accumulated snowfall (m)
 - Uses a variable/effective SLR combines snow + sleet
 - Recommended field to look at for snowfall accumulation totals
- TSNOWP (RRFS only) total snow precipitation accumulation (kg/m2) water equivalent
- FRZR (RRFS/HRRR) freezing rain accumulation (kg/m2) water equivalent
- FROZR (RRFS/HRRR) sleet accumulation (kg/m2) water equivalent
- % of frozen precip quantifies the % of hydrometeors reaching the surface as snow or sleet
 - Freezing rain has a % of frozen precip value of 0
 - High values indicate snow accumulation is favorable, low values indicate mixed precip is likely



Precipitation Type





*Thanks to Geoff Manikin (MDL) for material on this slide

- RRFS utilizes the same method as the RAP/HRRR for calculating precipitation type
- Based on the explicit prediction of hydrometeors (snow, rain, graupel) reaching the surface from the Thompson microphysics
- Can get 'yes' answers for multiple types
- Computes snow fraction (fallen snow in past hour / total snow + rain over past hour) to determine potential for snow/rain/freezing rain
- Also checks fall rate for graupel to determine potential for sleet (IP)



Colorado Snowstorm – 28-29 Oct 2023

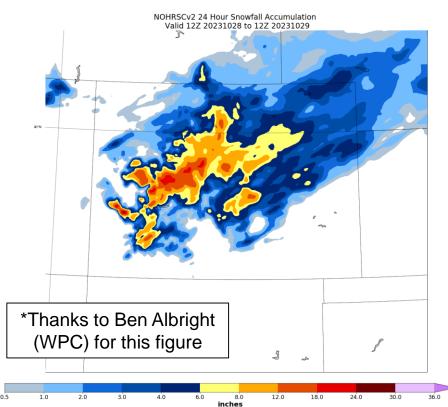


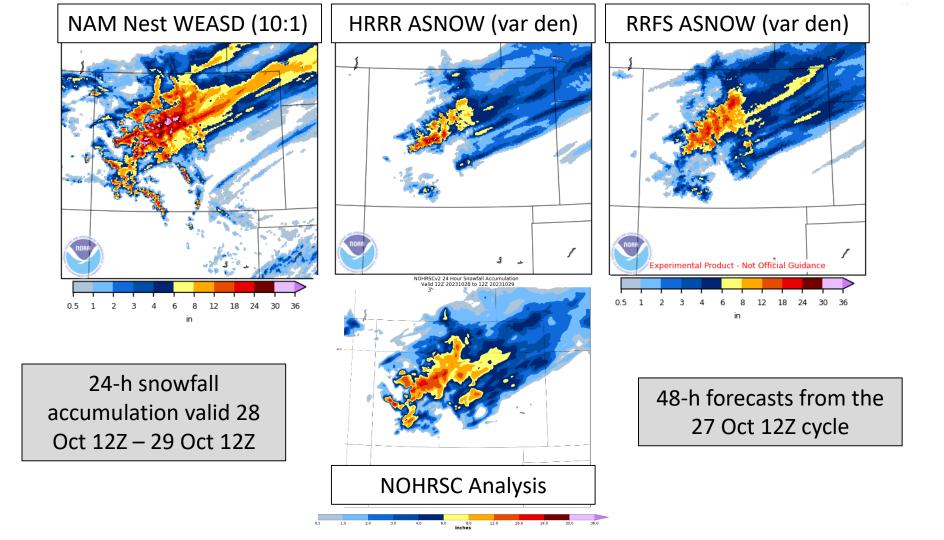
- 24-h snowfall accumulation valid
 28 Oct 12Z 29 Oct 12Z
 - RRFS/HRRR ASNOW (variable density)
 - NAM nest WEASD (10:1)

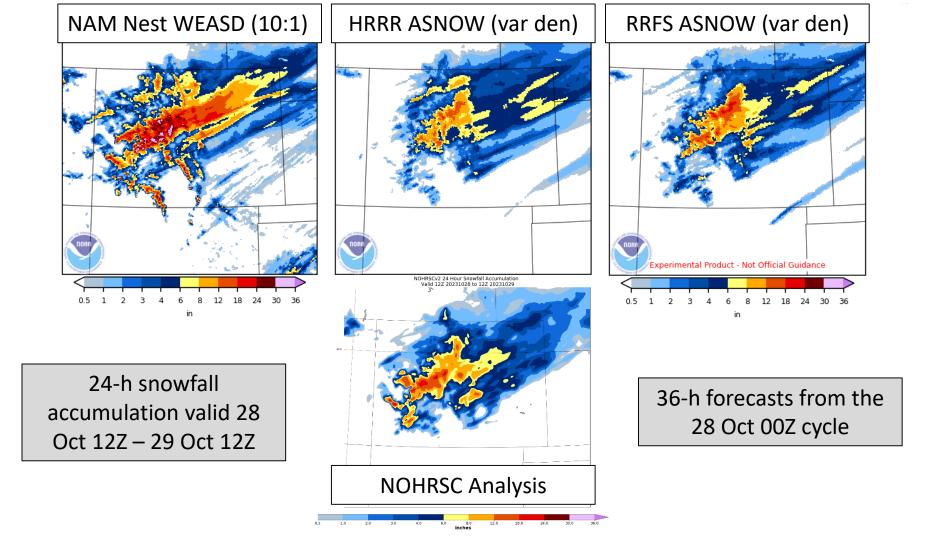


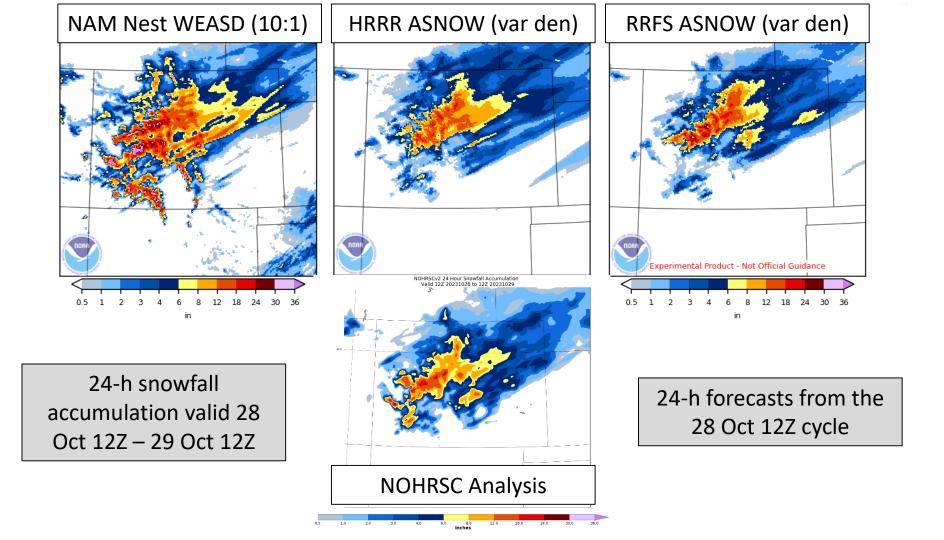
31 Oct: southwest Colorado at ~13,000 ft











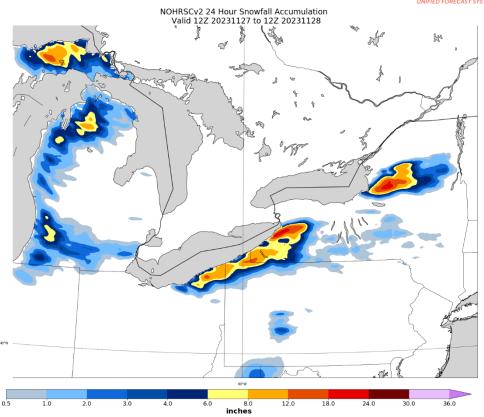


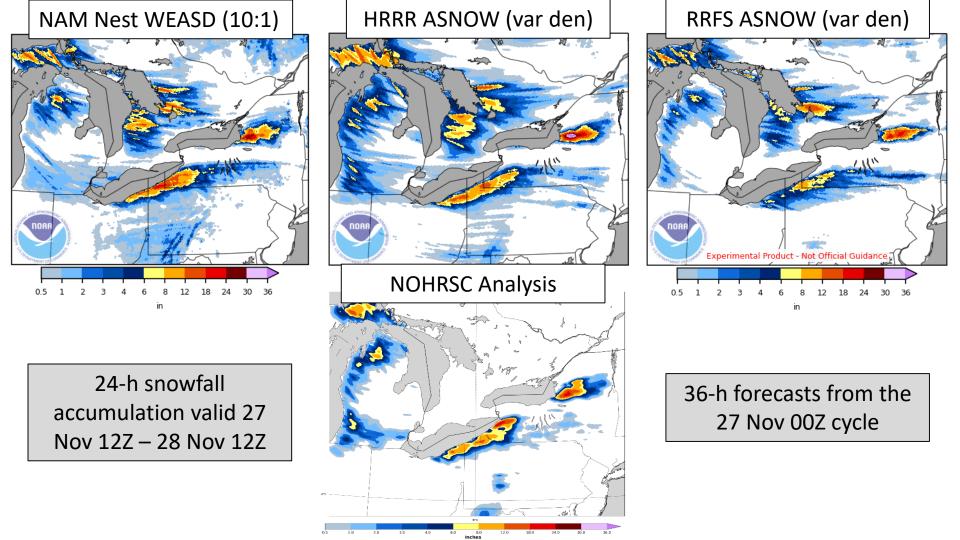
Lake Effect snow – 27-28 Nov 2023

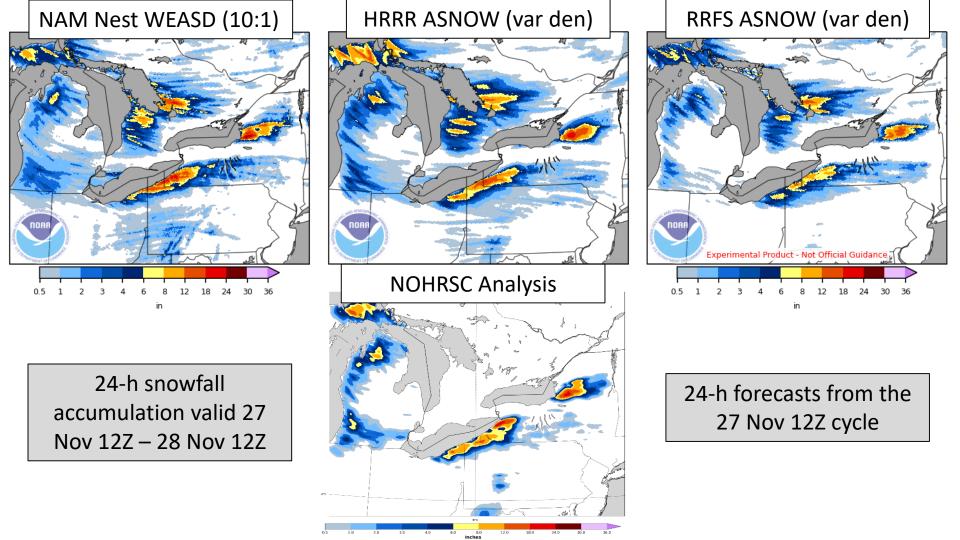


- 24-h snowfall accumulation valid 27
 Nov 12Z 28 Nov 12Z
- Note: NOHRSC only covers CONUS, so ignore the snowfall over Canada
- RRFS uses FVCOM Great Lakes data – check out Christiane Jablonowski's (Univ. of Michigan) WWE seminar on 8 Feb for more information!

*Thanks to Ben Albright (WPC) for this figure





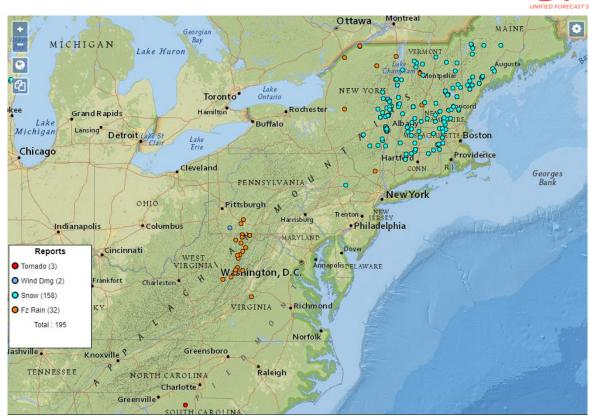


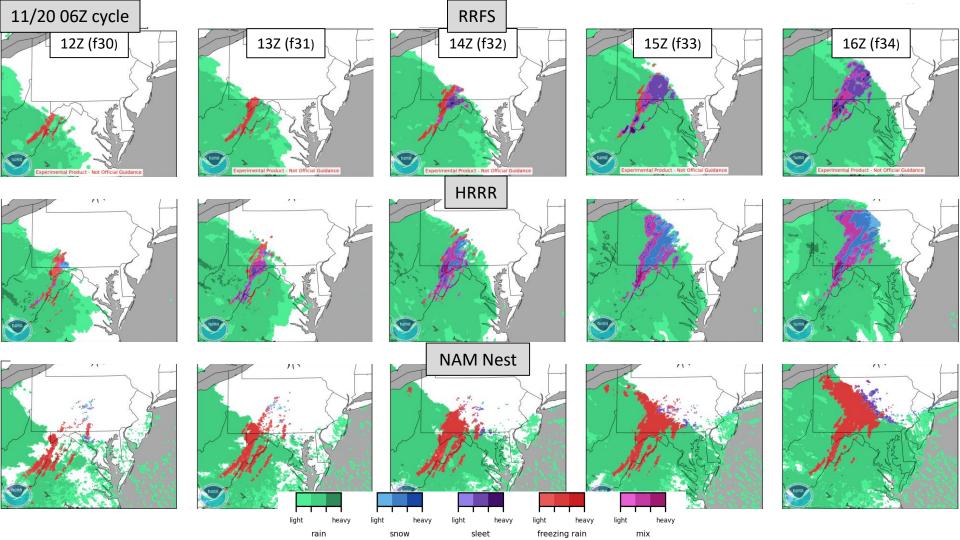


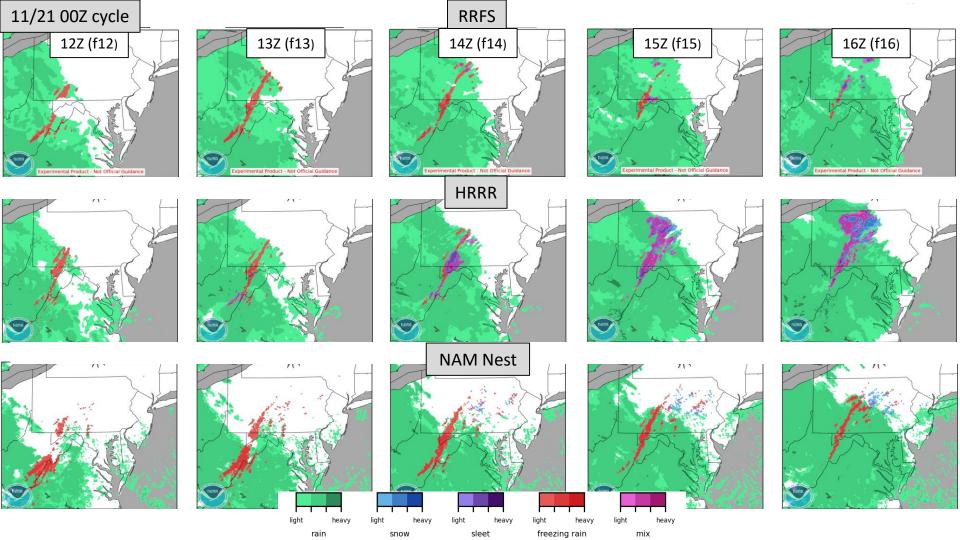
West Virginia/Maryland Freezing Rain – 21 Nov

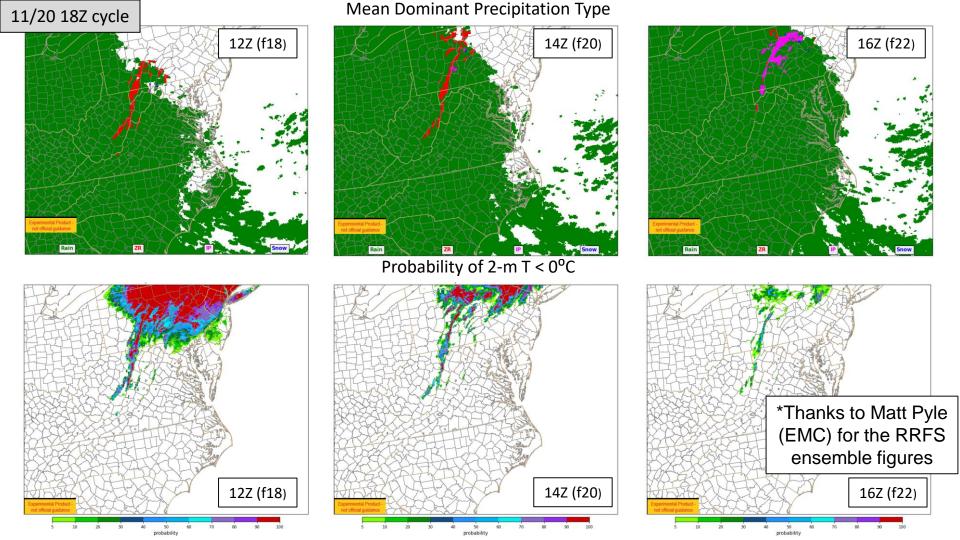
ov

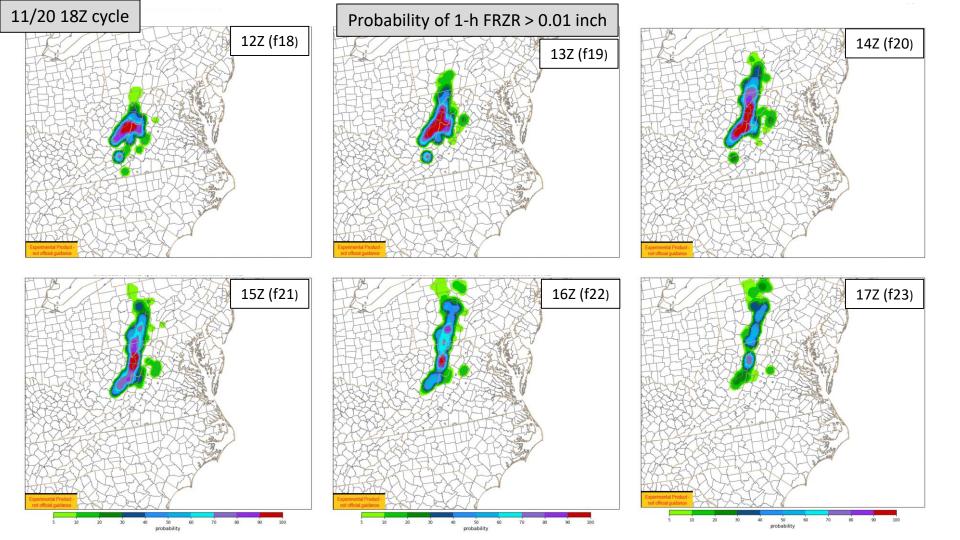
- 23 freezing rain reports in WV/MD occurred between 1230Z and 17Z
- No reports of sleet
- Precip type RRFS, HRRR, NAM nest
 - Note: NAM nest uses the NCEP dominant method; no mixed precip
- RRFS ensemble products
 - Mean dominant ptype
 - Prob 2-m T < 0°C
 - Probs for 1-h/6-h freezing rain

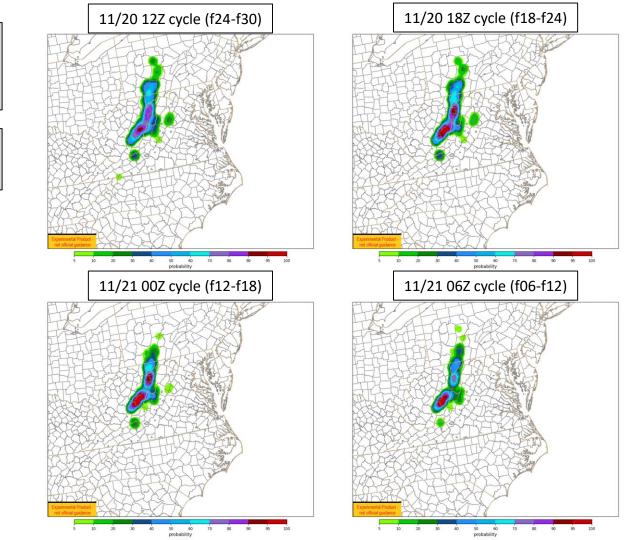












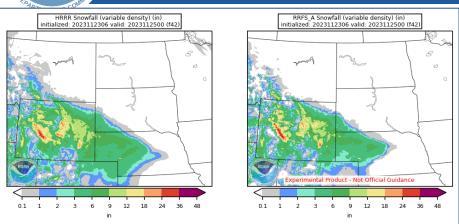
Probability of 6-h FRZR > 0.1 inch

Valid 11/21 12Z - 18Z



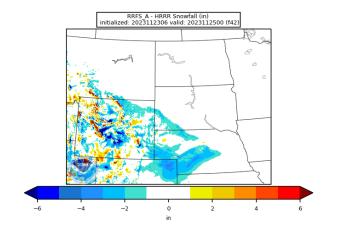
Snow Depth (SNOD) Issue in RRFS





ASNOW (Variable Density) RRFS vs HRRR

 Similar snowfall accumulation forecasts from the HRRR and RRFS



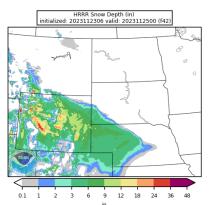
*Thanks to Marc Chenard (WPC) for material on this slide and the next 4 slides




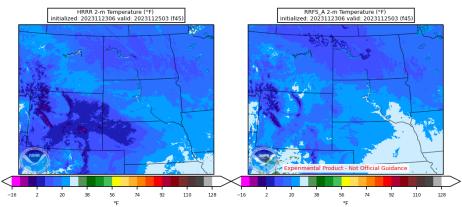
Snow Depth (left) and 2m Temperatures (right)

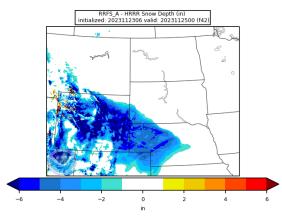


RRFS vs HRRR

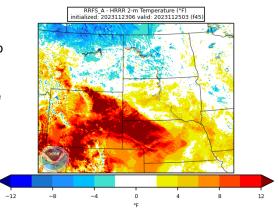








- Much larger snow depth differences between HRRR and RRFS
- Where did the accumulated snow go in WY/CO/NE?
- Results in big temperature differences as well. HRRR has more snow depth, thus much colder surface temperatures.
- Truth was probably in between, but RRFS definitely too warm

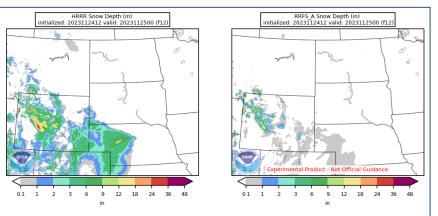


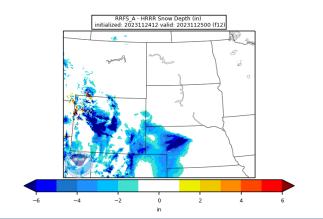


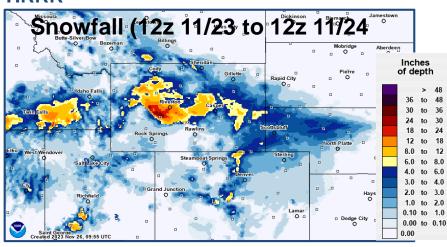
Snow Depth



RRFS vs HRRR





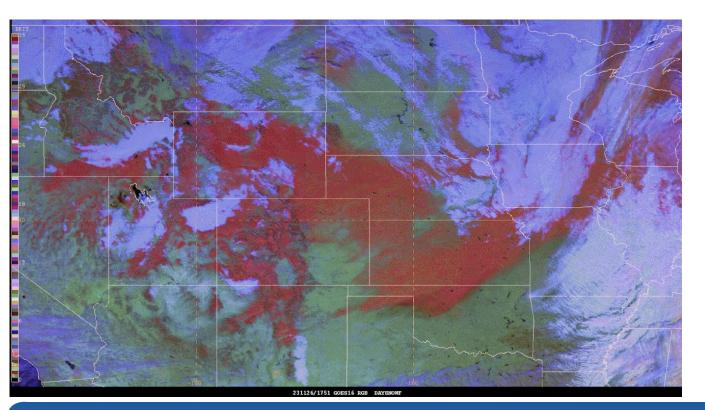


- Same valid time as previous slide. This is a 12 hr forecast and the previous slide a 42 hr.
- HRRR snow depth is lower than its 42 hr forecast, indicating it was probably initially overdone.
- RRFS seems way underdone with its snow depth when looking at past 24 hrs observed snowfall ending 12z on the 24th. Its 42 hr forecast was better (previous slide).

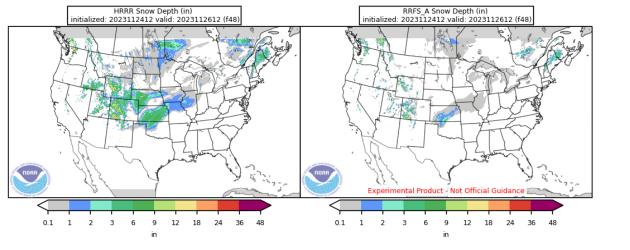


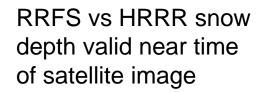
Satellite Snow Cover

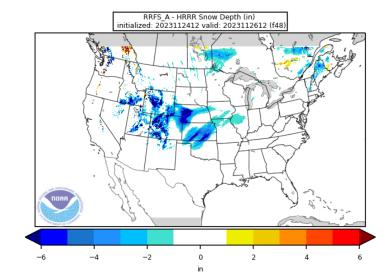




- Red is snow
- Can't really judge magnitude of snow depth from this image
- However can tell that the RRFS SNOD coverage is too low (see next slide)







Differences in snow accumulation not big, thus most differences coming from handling of accumulating snow depth from falling snow



Snow Depth (SNOD) Issue in RRFS – Summary



- RRFS snow depth runs much lower than the HRRR and Nam Nest (not shown here)
 - Both initialized snow depth and snow depth accumulated over the model run
- RRFS snow accumulation is in the ballpark of the HRRR and Nam Nest
 - Suggests snow depth differences are coming from how the model is accumulating snow depth from the falling snow and not an issue with snowfall forecasts
- 2m Temperatures are warmer in the RRFS due to the lower snow depth.
- Verification is a bit tricky but would suggest...
 - RRFS snow depth coverage and magnitudes are too low, but HRRR snow depth might be a bit too high. Somewhere in between seems closest to obs.
 - RRFS 2m temperatures too warm over areas that have snow (likely because RRFS has too little or no snow cover). HRRR might be too cold. Reality again somewhere in between
- The RRFS development team is actively looking into this. Upcoming bug fix.



Summary

- RRFS will be a major change
 - Consolidating a large fraction of operational CAM guidance with a single, unified 3-km system covering North America
- Targeting a science freeze at the end of March 2024 followed by a mid 2025 implementation

Thanks for listening!

Email: Benjamin.Blake@noaa.gov

Website for comparison graphics, experiment change log, model namelists, verification statistics:

https://www.emc.ncep.noaa.gov/users/emc.campara/rrfs

